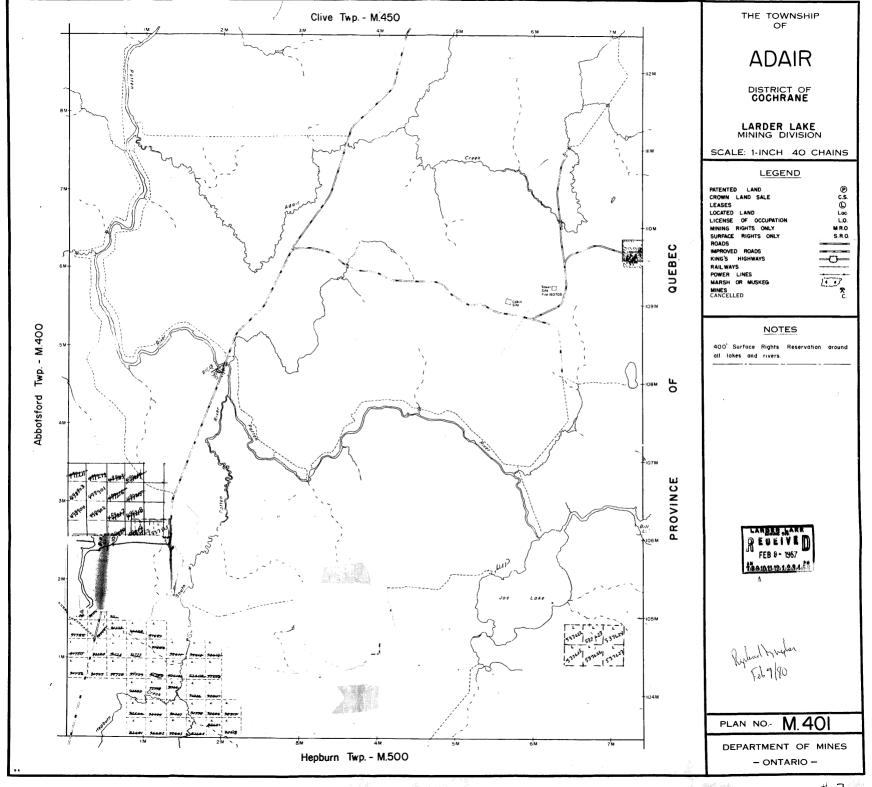
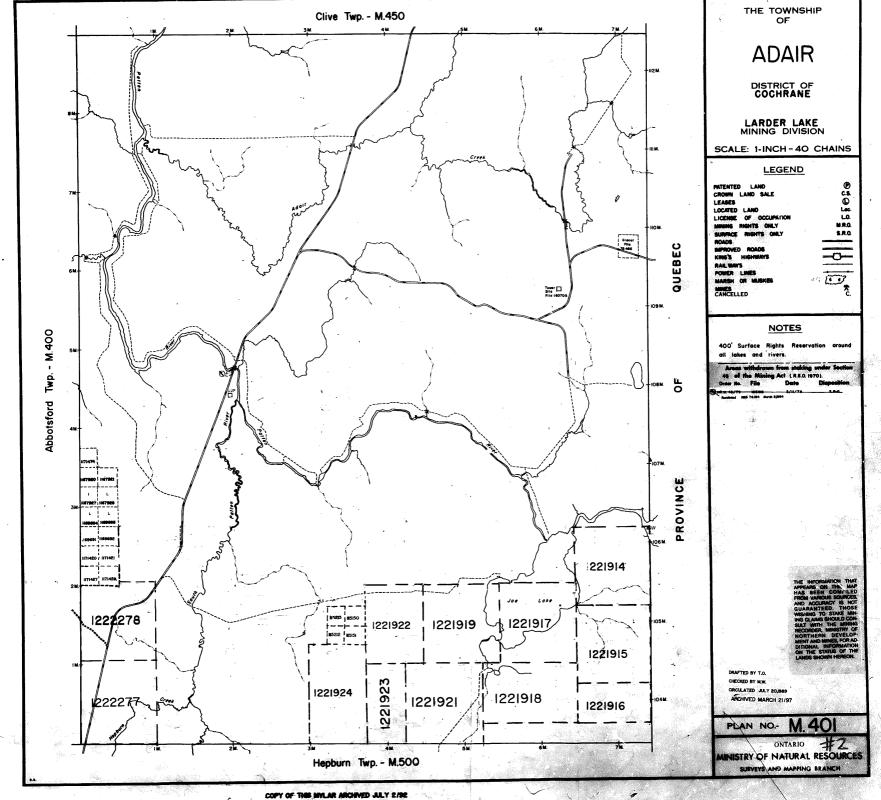
Terms of Use: NOTICE: This is a dated, archived document that does not represent current mining claim activity in Ontario. This archived document is provided for information purposes only and MNDM and the Government of Ontario accept no liability and make no warranty or any representation regarding the use, accuracy, applicability, completeness, performance, availability, security or reliability of the information. \*This archive "Historical Claim Map" does not meet provincial accessibility standards. If you need accessible formats, communication support or would like information about this map please contact the Provincial Recording Office @ 1-888-415-9845 Ext 5784. For current mining claim status, please use the MNDM online claim maps website at: http://www.mndm.gov.on.ca/en/mines-and-minerals/applications/claimaps





MINING RECORDER RECEIVED

ABBOTSFORD

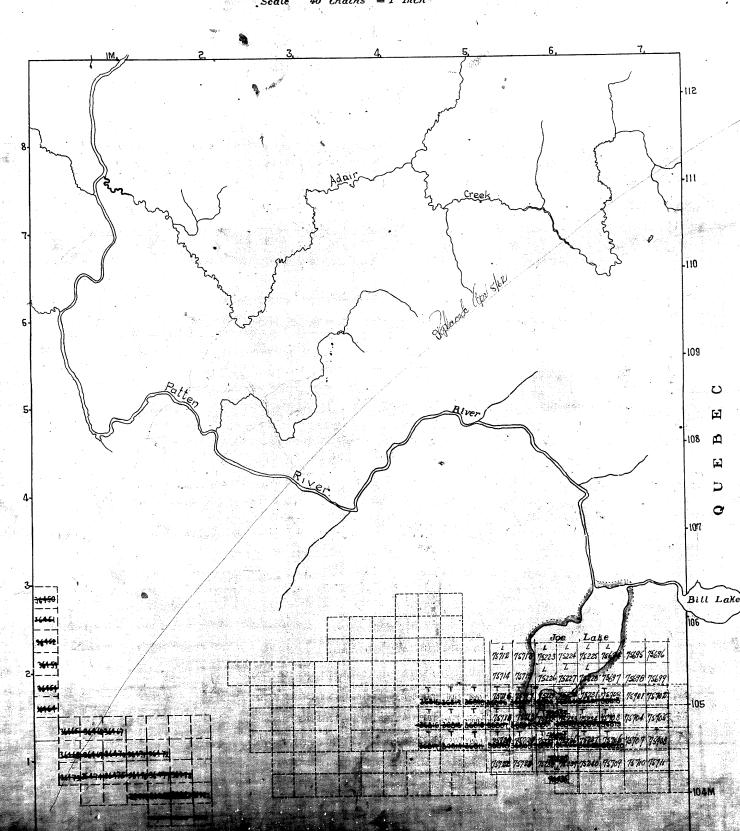
## ADATR

M-401

DISTRICT OF COCHRANE

LARDER LAKE MINING DIVISION

Scale 40 Chains = 1 Inch



ABBOTSFORD

## LEGEND

CANCELLED
PATERITED LAND
CROWN LAND SALE
LEANIS
LOCATED LAND
LICENSE OF OCCUPATION
MINING FIGHTS OND
SURFACE FIGHTS OND

## ADAIR

M-401

DISTRICT OF COCHRANE
LARDER LAKE MINING DIVISION

Scale 40 Chains = 1 Inch

MINING RECORDER
RECEIVED

APR 5 1962

KIRKLAND LAKE . COT.

