



THE TOWNSHIP  
OF  
**SOUTH CROSBY**  
COUNTY OF  
LEEDS

EASTERN ONTARIO  
MINING DIVISION

SCALE: 1-INCH = 40 CHAINS

**LEGEND**

PATENTED LAND	⊙
CROWN LAND SALE	C.S.
LEASES	⊖
LOCATED LAND	Loc.
LICENSE OF OCCUPATION	L.O.
MINING RIGHTS ONLY	M.R.O.
SURFACE RIGHTS ONLY	S.R.O.
ROADS	—
IMPROVED ROADS	—
KINGS HIGHWAYS	—
RAILWAYS	—
POWER LINES	—
MARSH OR MUSKOG	—
MINES	⊗
ORIGINAL SHORE LINE - NEWBORO L.	—

**NOTES**

This Map Is Not To Be Used  
FOR SURVEY PURPOSES

400' Reserve around all Lakes and Rivers  
to Dept. of Lands & Forests.

For Status Of Islands In All Lakes In This Twp  
Please Contact Dept. of Lands & Forests.

MINING LANDS -  
DATE OF ISSUE  
OCT 17 1973  
MINISTRY  
OF NATURAL RESOURCES

PLAN NO. - M.1994

ONTARIO  
MINISTRY OF NATURAL RESOURCES  
SURVEYS AND MAPPING BRANCH

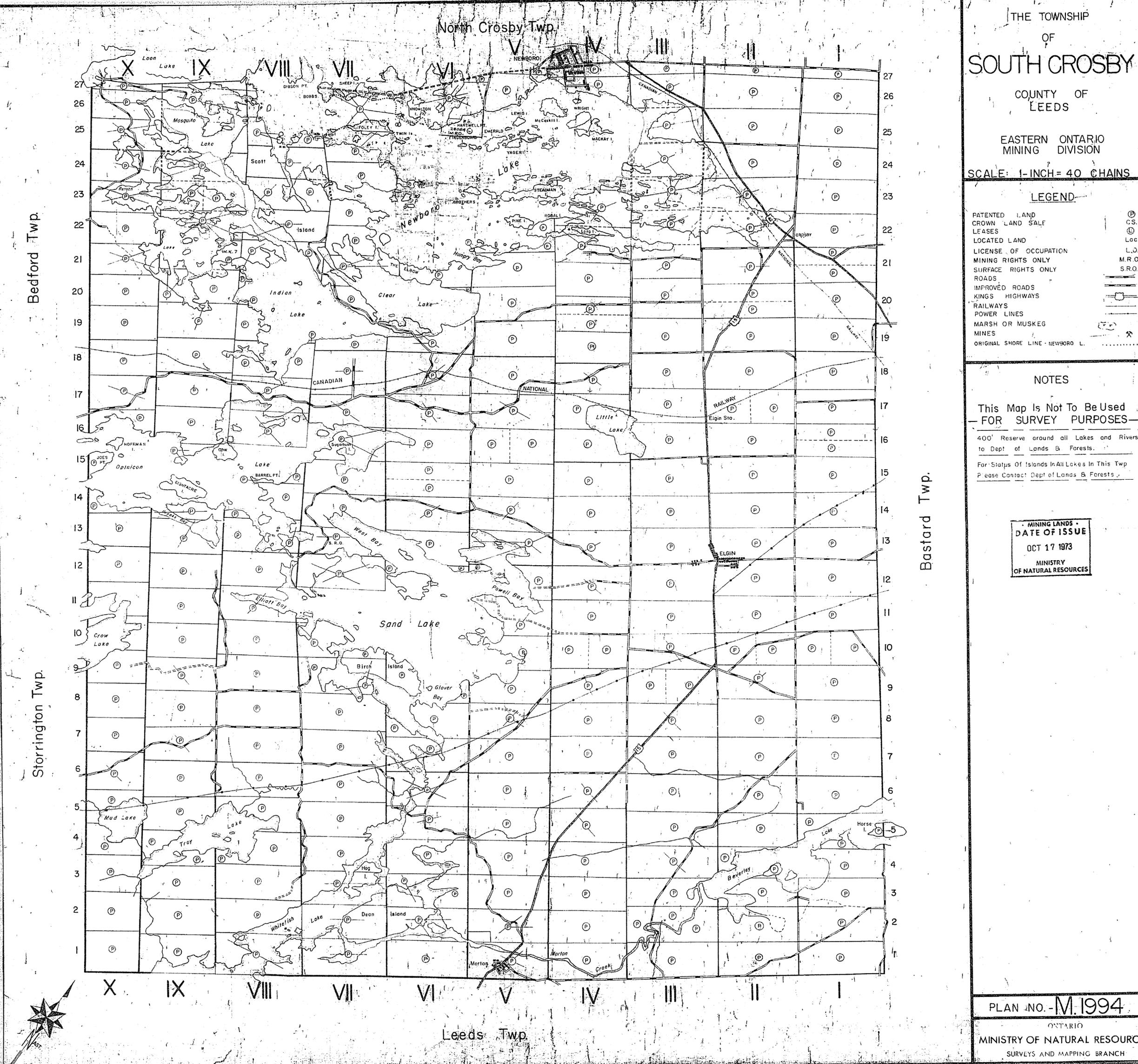
Bedford Twp.

Bastard Twp.

Storrington Twp.

North Crosby Twp.

Leeds Twp.



THE TOWNSHIP  
OF  
**SOUTH CROSBY**  
COUNTY OF  
LEEDS

EASTERN ONTARIO  
MINING DIVISION

SCALE: 1-INCH = 40 CHAINS

**LEGEND**

PATENTED LAND	(P)
CROWN LAND SALE	C.S.
LEASES	(L)
LOCATED LAND	Loc.
LICENSE OF OCCUPATION	L.O.
MINING RIGHTS ONLY	M.R.O.
SURFACE RIGHTS ONLY	S.R.O.
ROADS	—
IMPROVED ROADS	—
KINGS HIGHWAYS	—
RAILWAYS	—
POWER LINES	—
MARSH OR MUSKEG	(M)
MINES	(X)
ORIGINAL SHORE LINE - NEWBORO L.	.....

**NOTES**

This Map Is Not To Be Used  
FOR SURVEY PURPOSES

400' Reserve around all Lakes and Rivers.  
to Dept. of Lands & Forests.

For Status Of Islands In All Lakes In This Twp  
Please Contact Dept of Lands & Forests.

MINING LANDS -  
DATE OF ISSUE  
NOV 20 1975  
MINISTRY  
OF NATURAL RESOURCES

PLAN NO. - M.1994

ONTARIO  
MINISTRY OF NATURAL RESOURCES  
SURVEYS AND MAPPING BRANCH

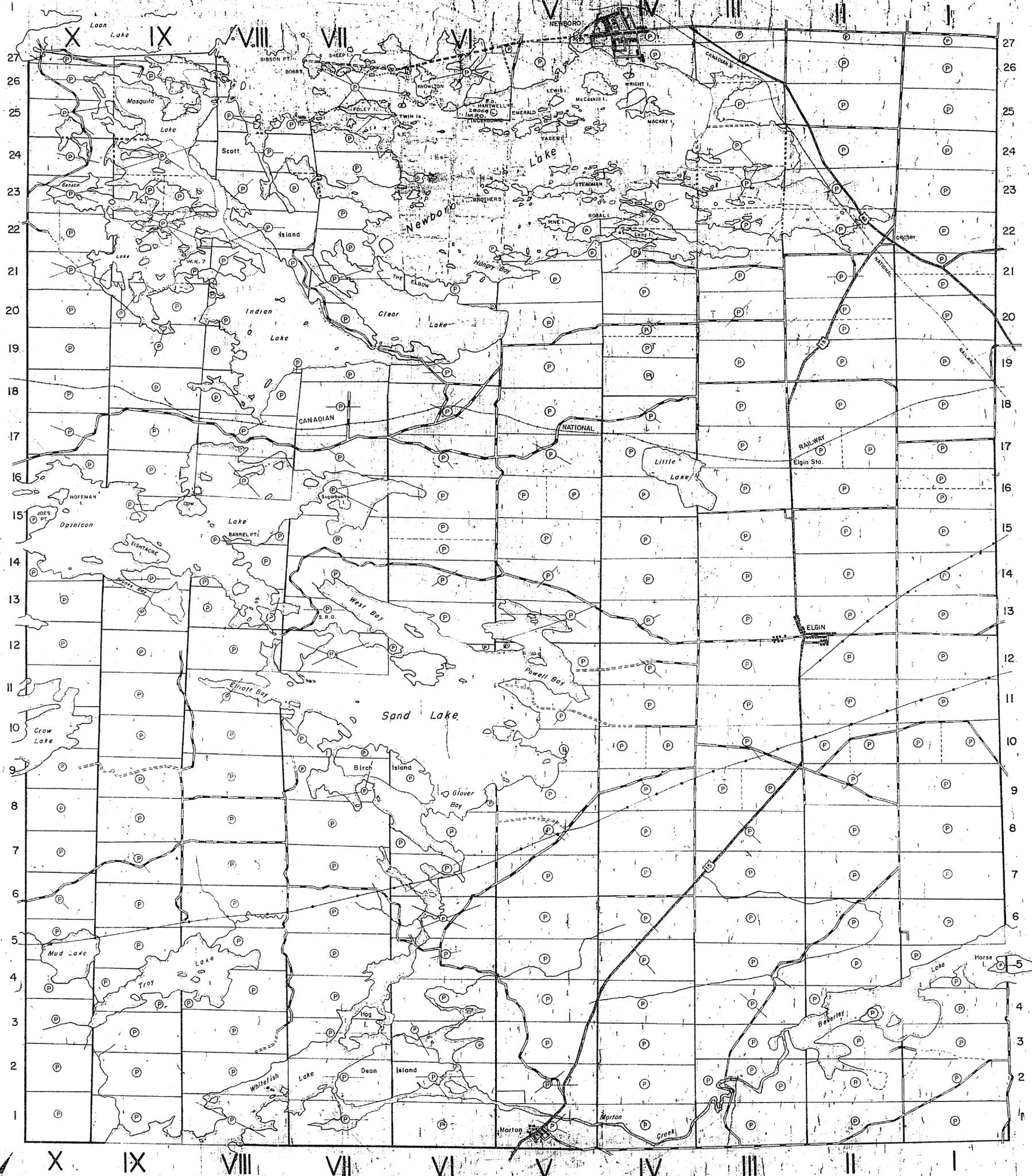
Bedford Twp.

Storrington Twp.

Bastard Twp.

North Crosby Twp.

Leeds Twp.



THE TOWNSHIP  
OF  
**SOUTH CROSBY**

COUNTY OF  
LEEDS  
EASTERN ONTARIO  
MINING DIVISION

M1994

SCALE: 1-INCH = 40 CHAINS

**LEGEND**

PATENTED LAND	(P)
CROWN LAND SALE	(CS)
LEASES	(L)
LOCATED LAND	(Loc)
LICENSE OF OCCUPATION	(L.O.)
MINING RIGHTS ONLY	(M.R.O.)
SURFACE RIGHTS ONLY	(S.R.O.)
ROADS	(---)
IMPROVED ROADS	(=)
KINGS HIGHWAYS	(=)
RAILWAYS	(=)
POWER LINES	(=)
MARSH OR MUSKEG	(M)
MINES	(M)
ORIGINAL SHORELINE NEWBORO LAKE	(---)

**NOTES**

This Map Is Not To Be Used  
FOR SURVEY PURPOSES  
400' Surface Rights Reservation along the  
shores of all lakes and rivers.  
For Status Of Islands In All Lakes In This Twp.  
Please Contact Ministry of Natural Resources.

DATE OF ISSUE  
SEP 23 1980  
SURVEYS AND MAPPING  
BRANCH

PLAN NO. - M.1994  
ONTARIO  
MINISTRY OF NATURAL RESOURCES  
SURVEYS AND MAPPING BRANCH

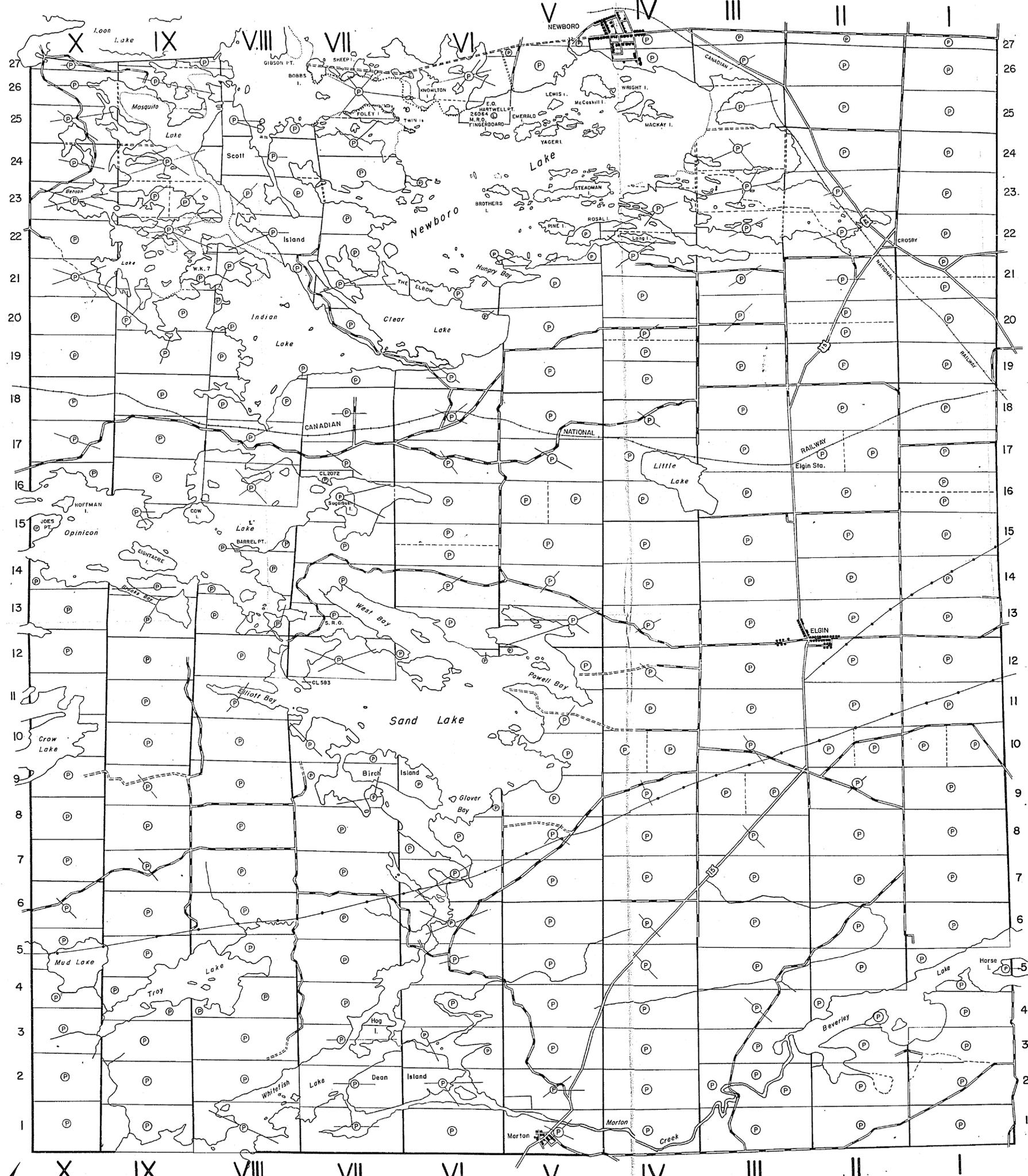
North Crosby Twp.

Bedford Twp.

Bastard Twp.

Storrington Twp.

Leeds Twp.



North Crosby Twp.

O.M. THE TOWNSHIP  
Brockville OF "E"  
M-1994  
**SOUTH CROSBY**

COUNTY OF  
LEEDS

EASTERN ONTARIO  
MINING DIVISION

SCALE: 1-INCH = 40 CHAINS

**LEGEND**

- |                                 |        |
|---------------------------------|--------|
| PATENTED LAND                   | Ⓟ      |
| CROWN LAND SALE                 | CS.    |
| LEASES                          | Ⓛ      |
| LOCATED LAND                    | Loc.   |
| LICENSE OF OCCUPATION           | L.O.   |
| MINING RIGHTS ONLY              | M.R.O. |
| SURFACE RIGHTS ONLY             | S.R.O. |
| ROADS                           | —      |
| IMPROVED ROADS                  | —      |
| KINGS HIGHWAYS                  | —      |
| RAILWAYS                        | —      |
| POWER LINES                     | —      |
| MARSH OR MUSKOGEE               | —      |
| MINES                           | —      |
| ORIGINAL SHORELINE NEWBORO LAKE | —      |

**NOTES**

This Map Is Not To Be Used  
FOR SURVEY PURPOSES

400' Surface Rights Reservation along the  
shores of all lakes and rivers.

For Status Of Islands In All Lakes In This Twp.  
Please Contact Ministry of Natural Resources.

DATE OF ISSUE

JUL 26 1982

Ministry of Natural Resources  
TORONTO

PLAN NO. - M.1994

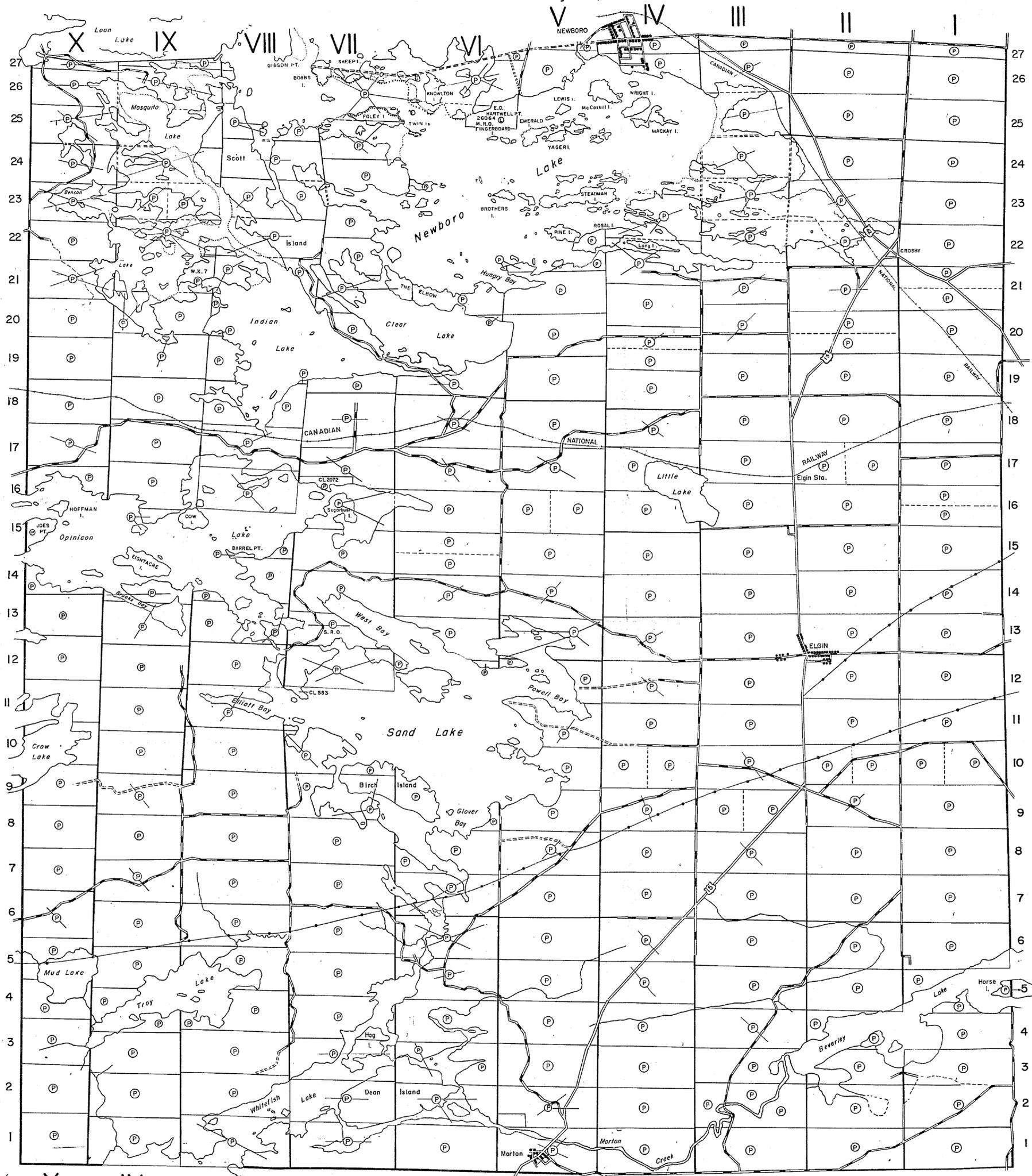
ONTARIO  
MINISTRY OF NATURAL RESOURCES  
SURVEYS AND MAPPING BRANCH

Bedford Twp.

Bastard Twp.

Storrington Twp.

Leeds Twp.



North Crosby Twp.

THE TOWNSHIP  
"E" OF M-1994

# SOUTH CROSBY

COUNTY OF  
LEEDS  
D.M. BROCKVILLE  
EASTERN ONTARIO  
MINING DIVISION

SCALE: 1-INCH = 40 CHAINS

### LEGEND

- PATENTED LAND (P)
- CROWN LAND SALE (C.S.)
- LEASES (L)
- LOCATED LAND (Loc.)
- LICENSE OF OCCUPATION (L.O.)
- MINING RIGHTS ONLY (M.R.O.)
- SURFACE RIGHTS ONLY (S.R.O.)
- ROADS
- IMPROVED ROADS
- KINGS HIGHWAYS
- RAILWAYS
- POWER LINES
- MARSH OR MUSKEG
- MINES
- ORIGINAL SHORELINE NEWBORO LAKE

### NOTES

This Map Is Not To Be Used  
FOR SURVEY PURPOSES

400' Surface Rights Reservation along the shores of all lakes and rivers.

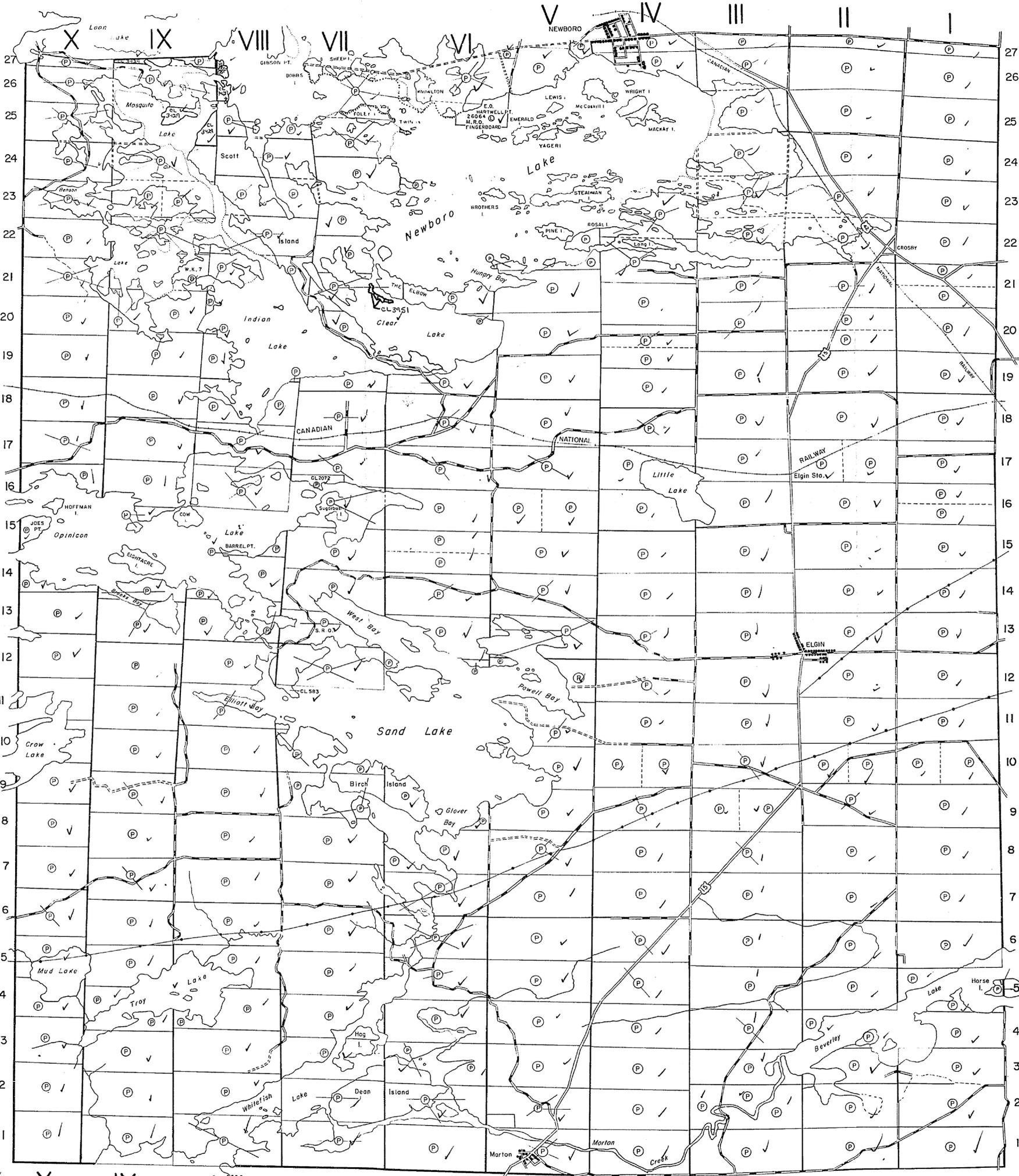
For Status Of Islands In All Lakes In This Twp.  
Please Contact Ministry of Natural Resources.

Bedford Twp.

Bastard Twp.

Storrington Twp.

Leeds Twp.



DATE OF ISSUE  
JUL 26 1983

PLAN NO. - IV, 1994

ONTARIO  
MINISTRY OF NATURAL RESOURCES  
SURVEYS AND MAPPING BRANCH



THE TOWNSHIP  
**E** OF **M1994**  
**SOUTH CROSBY**  
 COUNTY OF  
 LEEDS  
 DISTRICT MANAGER - BRACKVILLE  
**SOUTHERN ONTARIO**  
 MINING DIVISION  
 RESIDENT GEOLOGIST - TWEED  
 SCALE: 1-INCH = 40 CHAINS

**LEGEND**

- |                                 |        |
|---------------------------------|--------|
| PATENTED LAND                   | ● or ⊕ |
| CROWN LAND SALE                 | CS.    |
| LEASES                          | ⊙      |
| LOCATED LAND                    | Loc.   |
| LICENSE OF OCCUPATION           | L.O.   |
| MINING RIGHTS ONLY              | M.R.O. |
| SURFACE RIGHTS ONLY             | S.R.O. |
| ROADS                           | —      |
| IMPROVED ROADS                  | —      |
| KINGS HIGHWAYS                  | —      |
| RAILWAYS                        | —      |
| POWER LINES                     | —      |
| MARSH OR MUSKEG                 | —      |
| MINES                           | ⊗      |
| ORIGINAL SHORELINE NEWBORO LAKE | —      |
| PATENTED for S.R.O.             | ⊙      |

**NOTES**

This Map Is Not To Be Used  
 FOR SURVEY PURPOSES

400' Surface Rights Reservation along the shores of all lakes and rivers.

For Status Of Islands In All Lakes In This Twp.  
 Please Contact Ministry of Natural Resources.

NATURAL RESOURCES  
 JAN 17 1995  
 TITLES SECTION

PLAN NO. - **M.1994**

ONTARIO  
 MINISTRY OF NATURAL RESOURCES  
 SURVEYS AND MAPPING BRANCH

Bedford Twp.

Storrington Twp.

Bastard Twp.

North Crosby Twp.

Leeds Twp.

