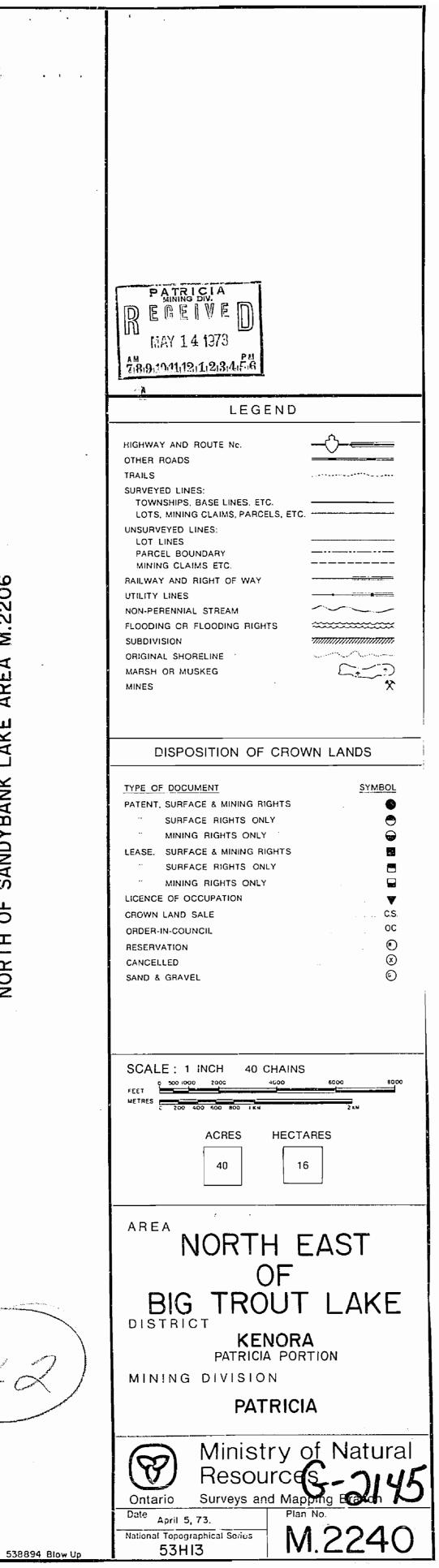
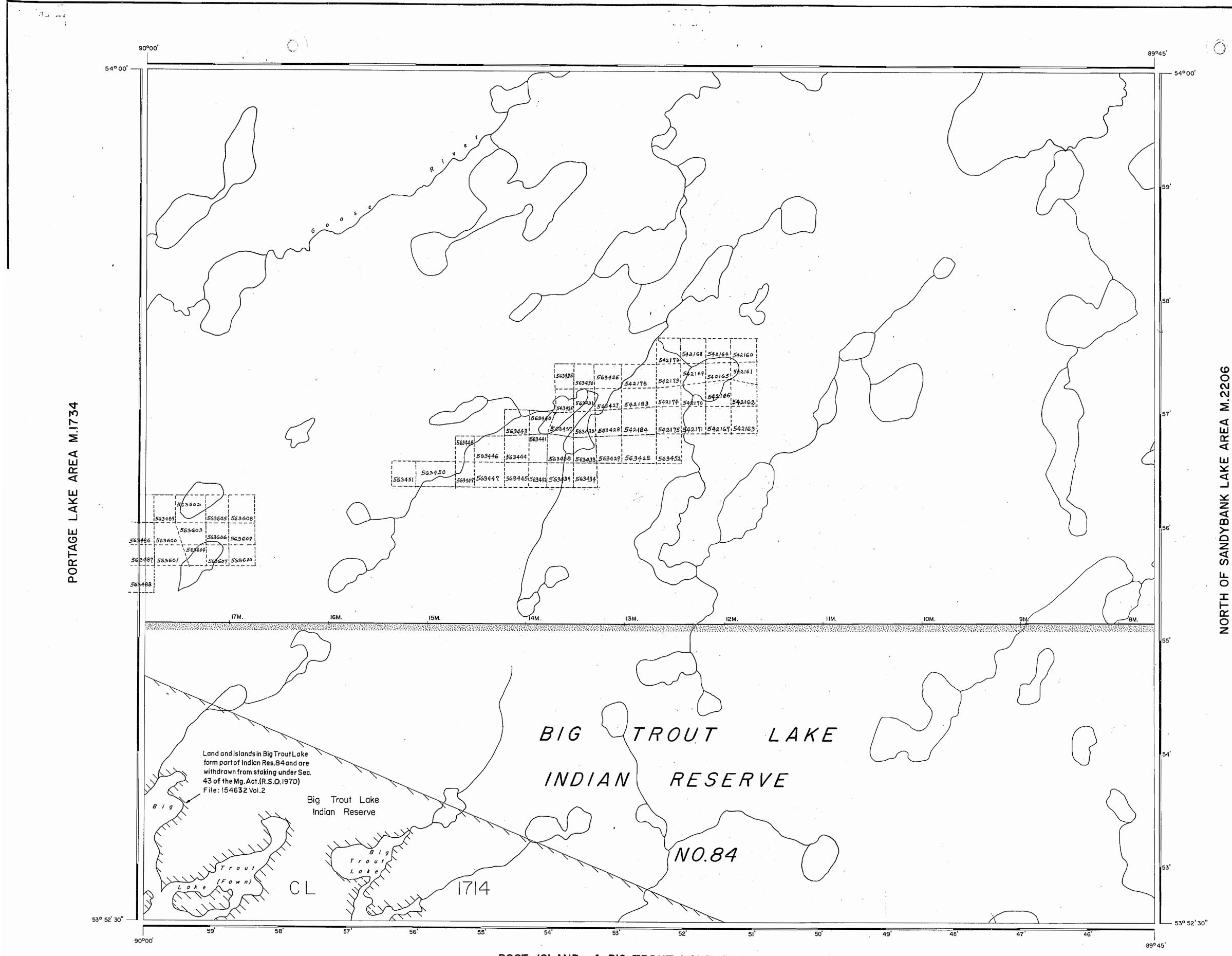


• • •

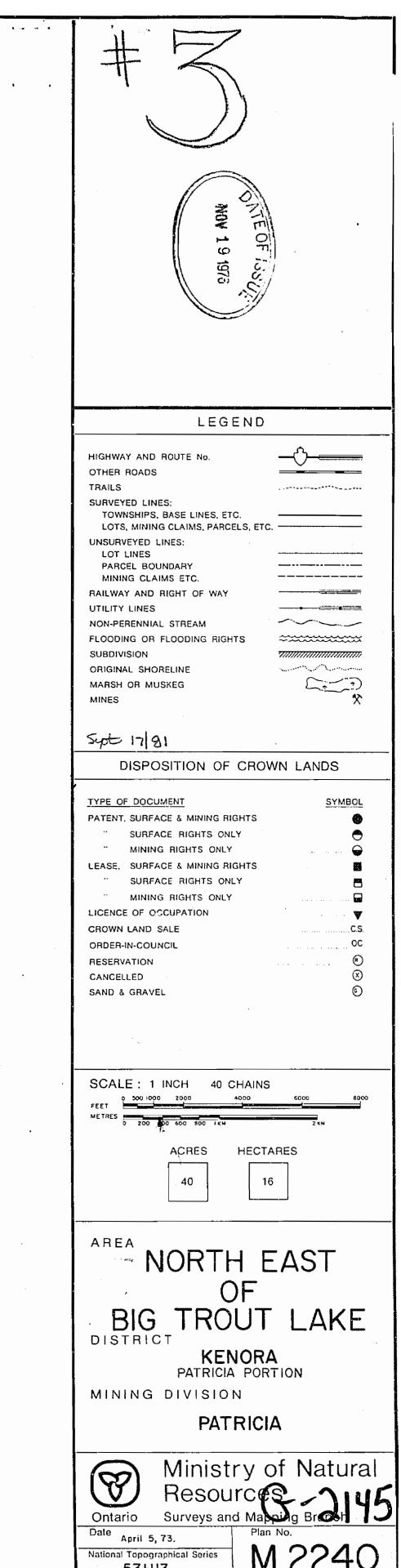
ARE ш  $\mathbf{X}$ 4 ш PORTAGE

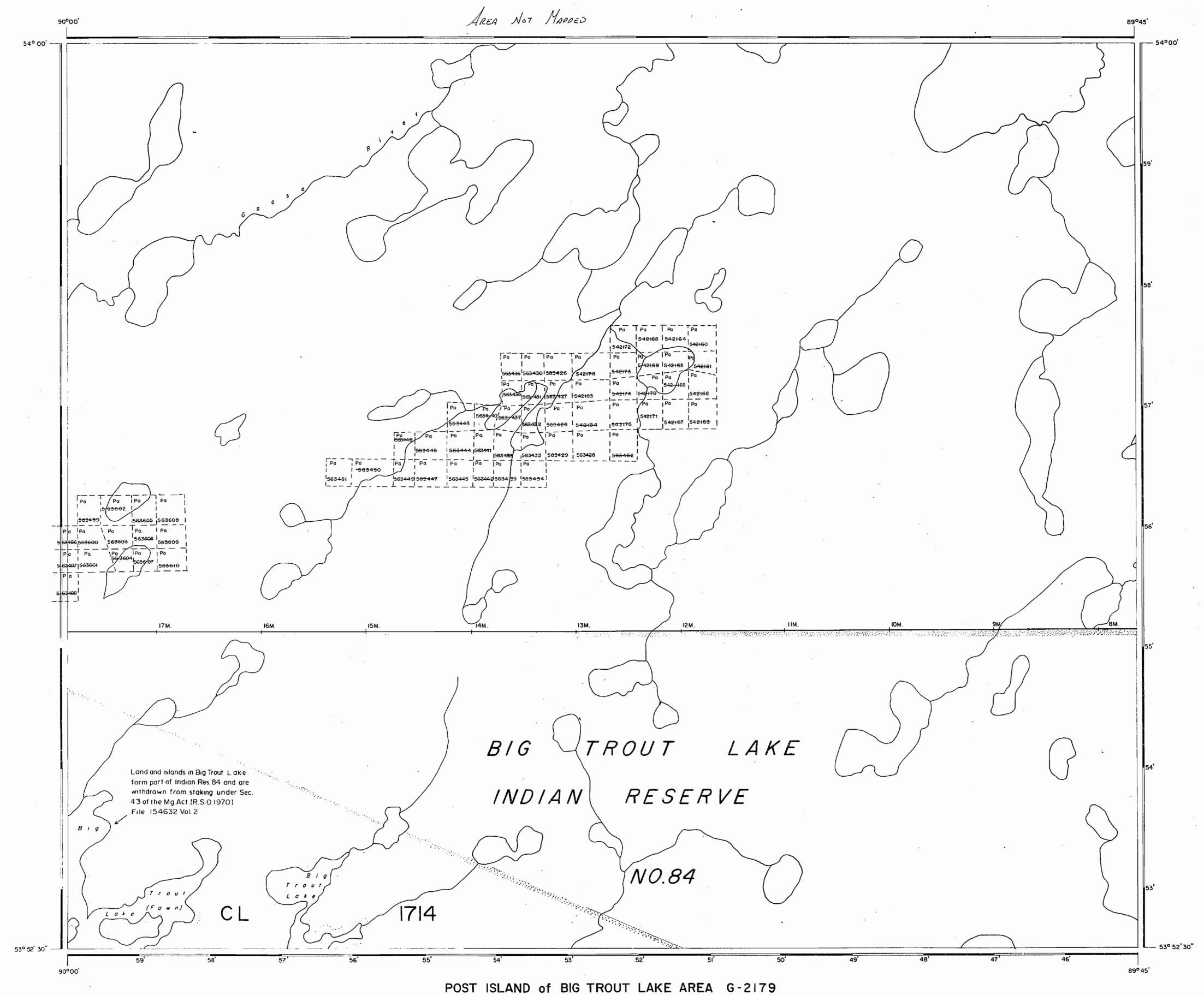
POST ISLAND of BIG TROUT LAKE AREA M.2215



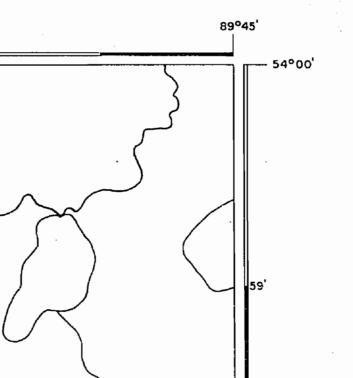


POST ISLAND of BIG TROUT LAKE AREA M.2215





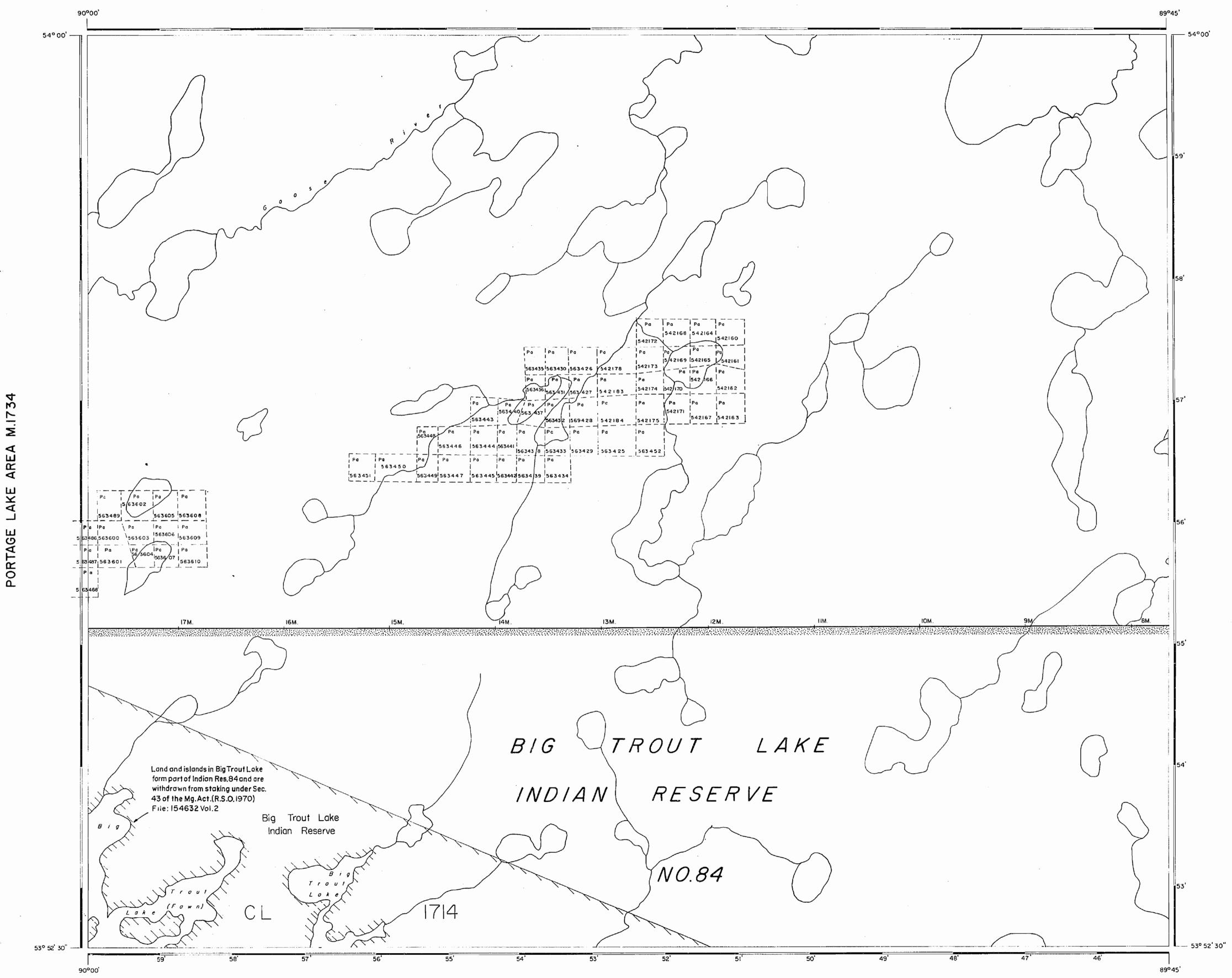
S ഗ ш R 4  $\mathbf{X}$ 4 ш G **PORTA**(





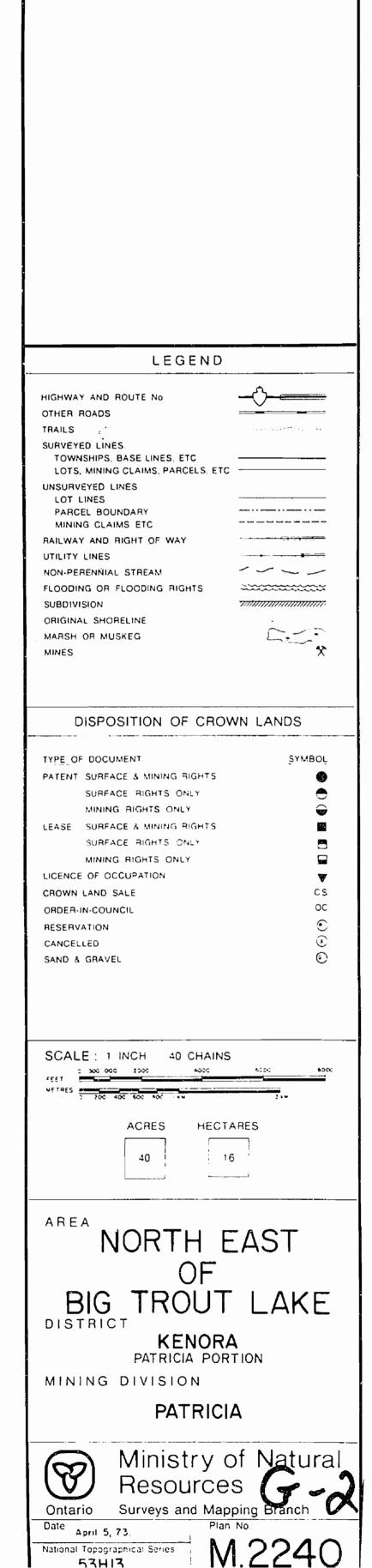
LEGEND -0-----HIGHWAY AND ROUTE No. \_\_\_\_\_ OTHER ROADS . . . . ------TRAILS SURVEYED LINES: TOWNSHIPS, BASE LINES, ETC. UNSURVEYED LINES: LOT LINES PARCEL BOUNDARY -----MINING CLAIMS ETC. \_\_\_\_ RAILWAY AND RIGHT OF WAY UTILITY LINES NON-PERENNIAL STREAM -----FLOODING OR FLOODING RIGHTS SUBDIVISION OR COMPOSITE PLAN RESERVATIONS and the second ORIGINAL SHORELINE ····· MARSH OR MUSKEG MINES TRAVERSE MONUMENT **DISPOSITION OF CROWN LANDS** TYPE OF DOCUMENT SYMBOL PATENT, SURFACE & MINING RIGHTS " . SURFACE RIGHTS ONLY .... ", MINING RIGHTS ONLY \_\_\_\_ LEASE, SURFACE & MINING RIGHTS. " , SURFACE RIGHTS ONLY. ", MINING RIGHTS ONLY. LICENCE OF OCCUPATION ORDER-IN-COUNCIL RESERVATION CANCELLED SAND & GRAVEL ſ NOTE: MINING RIGHTS IN PARCELS PATENTED PRIOR TO MAY 6, 1913, VESTED IN ORIGINAL PATENTEE BY THE FUBLIC LANDS ACT, R.S.O. 1970, CHAP. 380, SEC. 63, SUBJEC 1. Nor asport RECEIVED MAY 1 6 1984 A.M. 7181911011112111218141510 SCALE: 1 INCH = 40 CHAINS FEET 1000 2000 0 200 METRES (1 KM) AREA NORTH EAST OF BIG TROUT LAKE SIOUX LOOKOUT MINING DIVISION PATRICIA LAND TITLES / REGISTRY DÍVISION KENORA (PATRICIA PORTION) Ministry of Land Ø Natural Management Resources Branch Ontario Number Date FEBRUARY, 1984. G-2145

538894 Blow Up

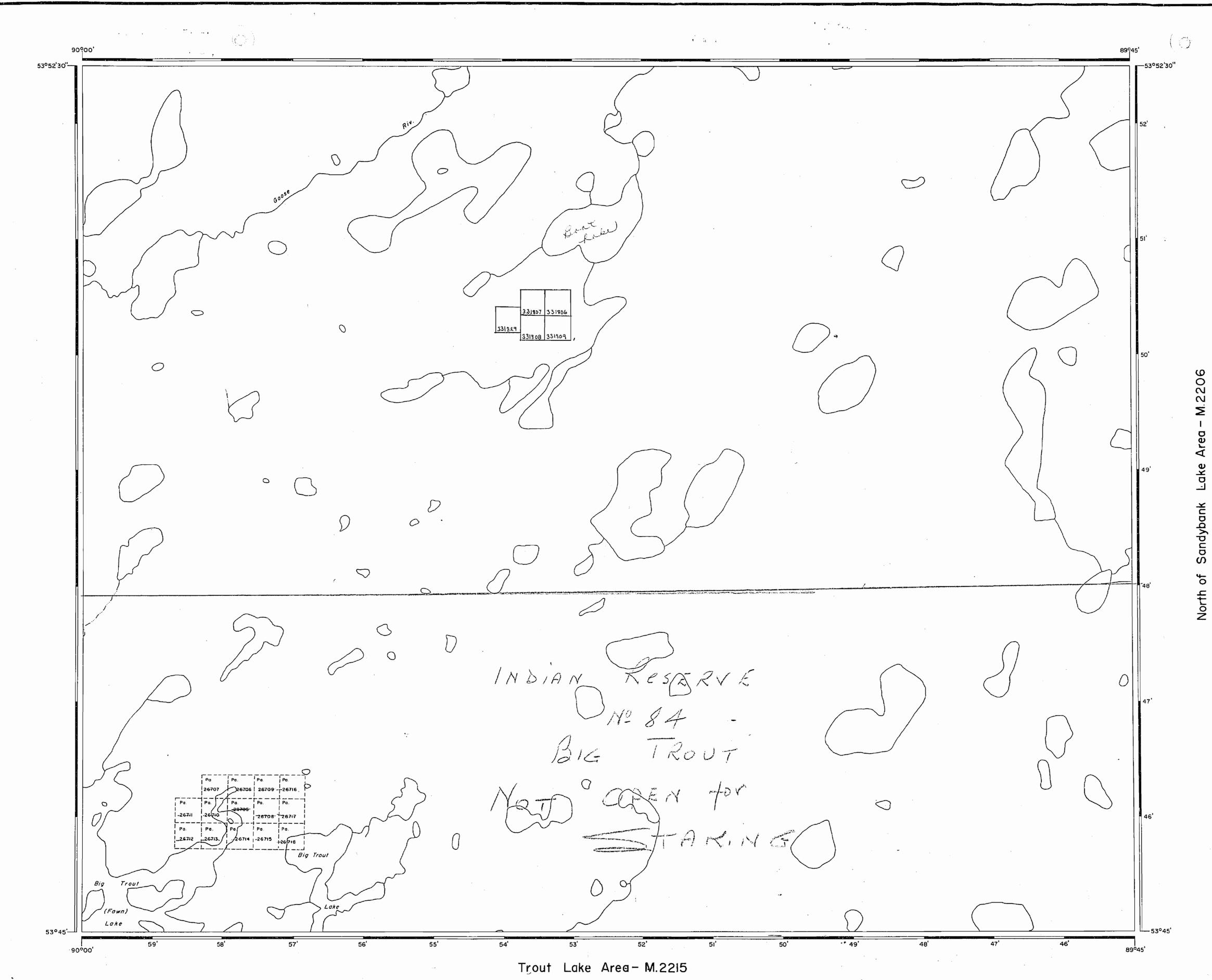


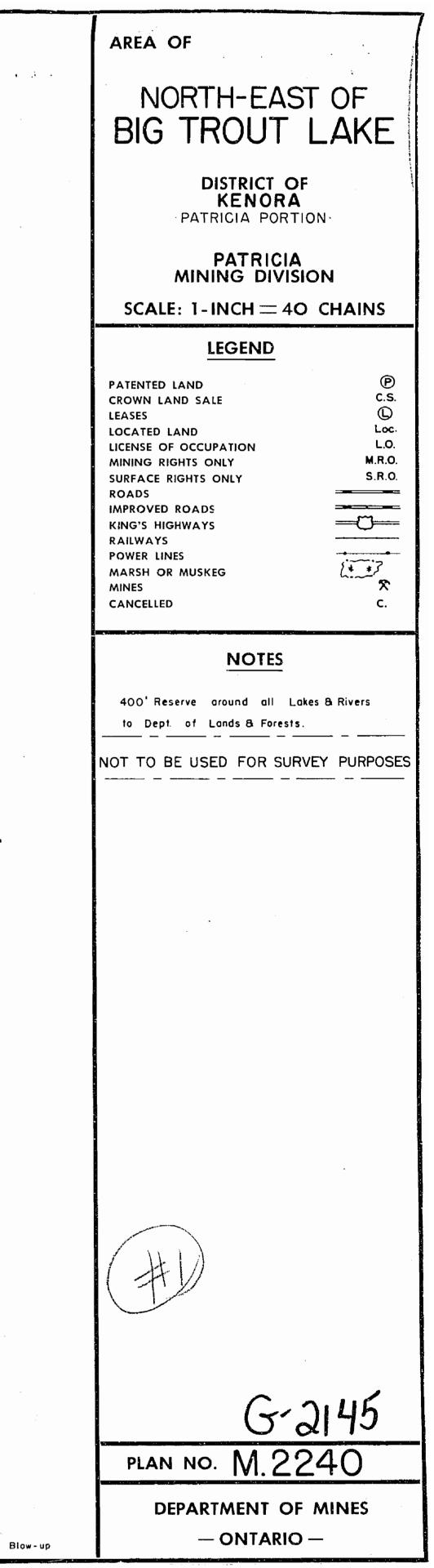
9

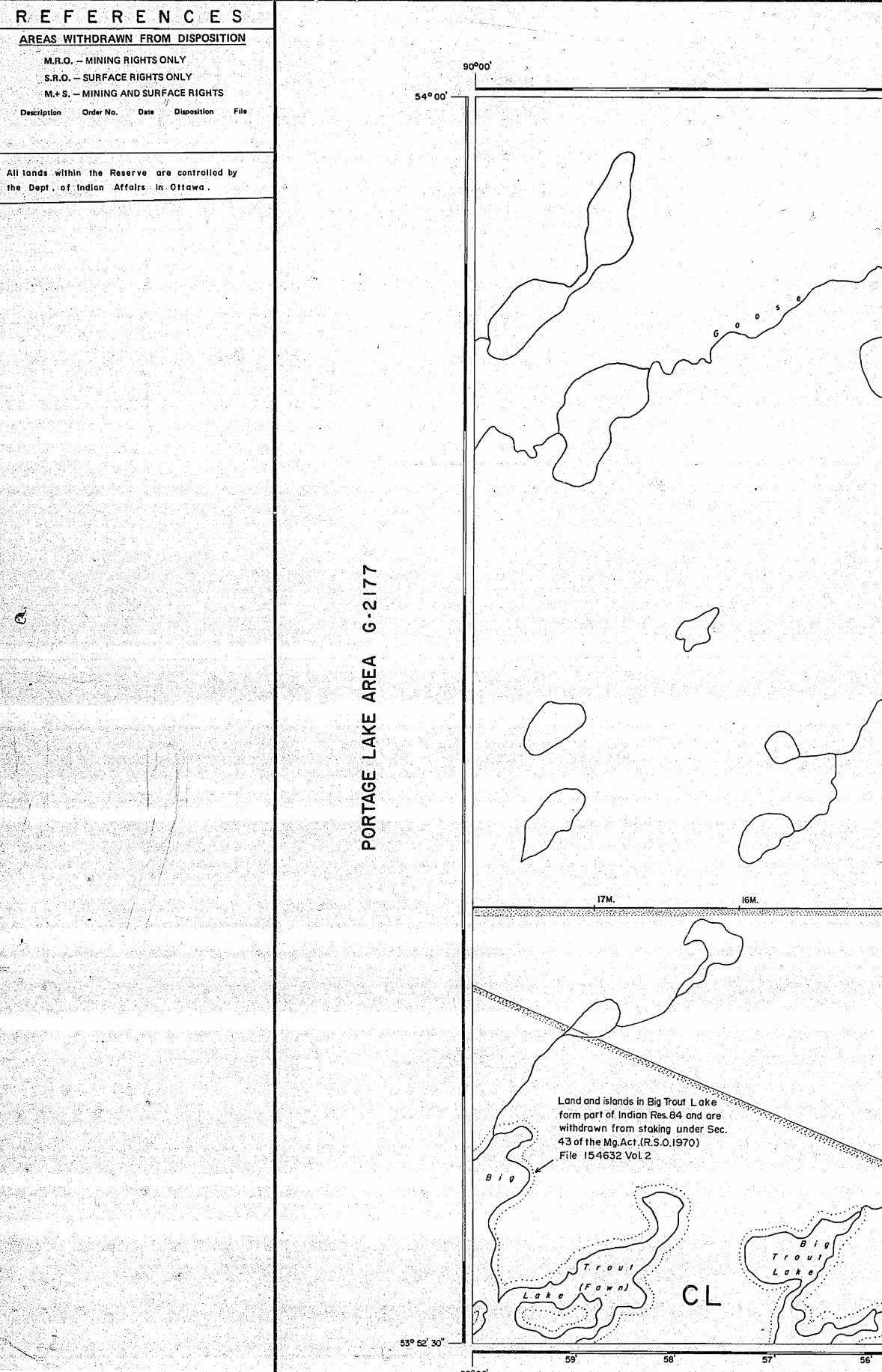
20



......







AREA NOT MAPPED in IIM. TROUT LAKE BIG RESERVE INDIAN NO.84 1714

POST ISLAND of BIG TROUT LAKE AREA G-2179

