

ORDER

SECTION 35, THE MINING ACT, R.S.O. 1990

ORDER NO. W-L-19/16

The SURFACE RIGHTS and MINING RIGHTS of the area outlined in red on the attached sketch, being unpatented mining claim L 3014000 situated in the Township of Flavelle (M-0220), in the Larder Lake Mining Division, containing 32 hectares more or less, are hereby WITHDRAWN from prospecting, staking out, sale or lease.

This area is WITHDRAWN while the Ministry determines the status of the lands.

Saving, excepting and reserving hereto and herefrom, all other lands patented, sold, leased or otherwise alienated by the Crown at the date of this Order.

Any alienated lands lying within the limits of this withdrawn area that revert to the Crown subsequent to the date of this Order will automatically be considered to be withdrawn as part of this Order.

This order comes into effect upon signing.

Date: APR 12 2016

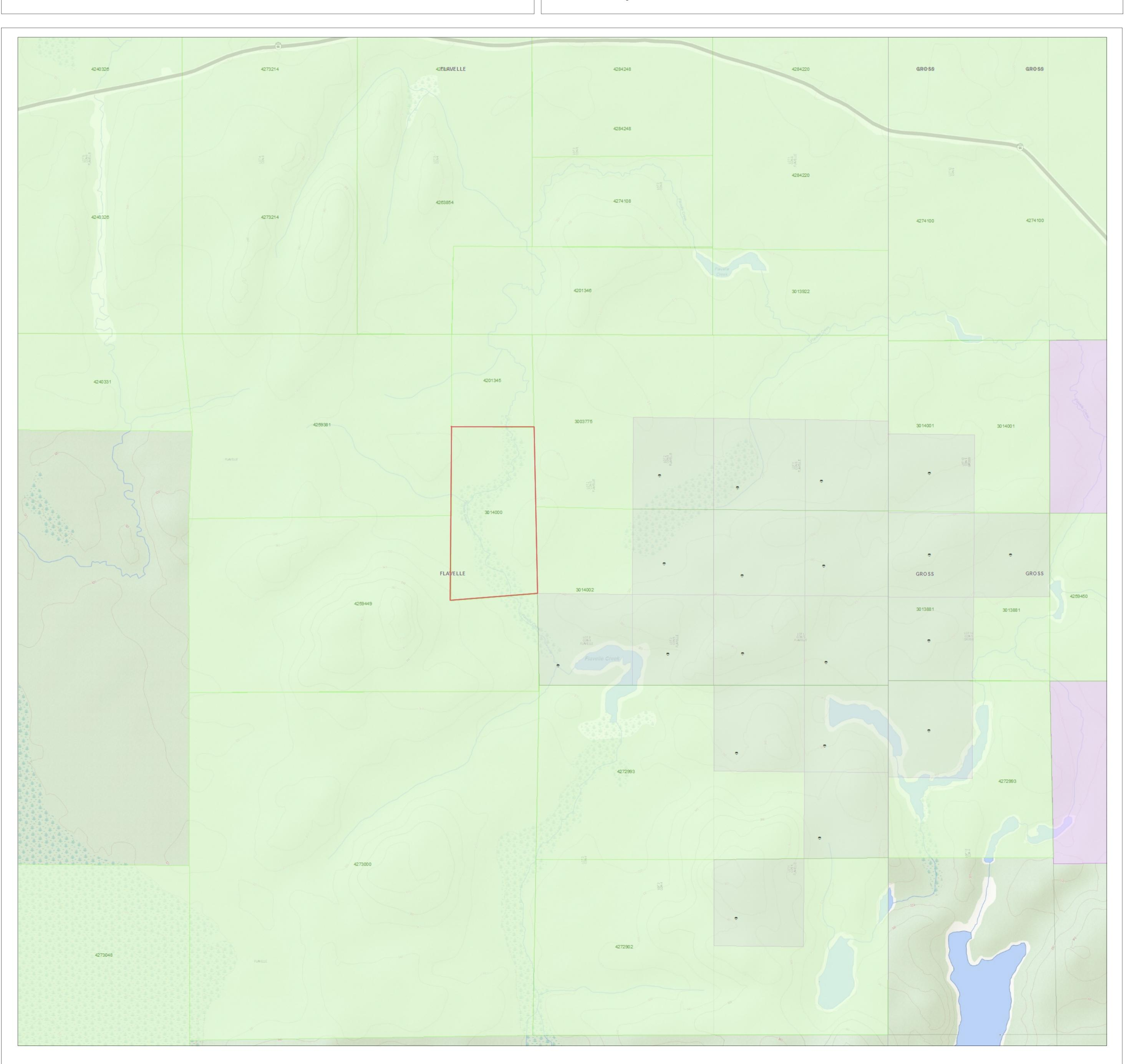
Time: 3:03 p.m.

ORIGINAL SIGNED BY CLIVE STEPHENSON

Clive Stephenson, A/ Senior Manager Mining Lands Section Mines and Minerals Division

Copies: Senior Manager, Mining Lands Section, MNDM, Sudbury Provincial Mining Recorder, MNDM, Sudbury Provincial Lands Specialist – CLR

Relief From Forfeiture





Those wishing to stake mining claims should consult with the Provincial Mining Recorders' Office of the Ministry of Northern Development and Mines for additional information on the status of the lands shown hereon. This map is not intended for navigational, survey, or land title determination purposes as the information shown on this map is compiled from various sources.

Completeness and accuracy are not guaranteed.

Map Notes:

W-L-19/16 Flavelle Township (M-0220) Larder Lake Mining Division

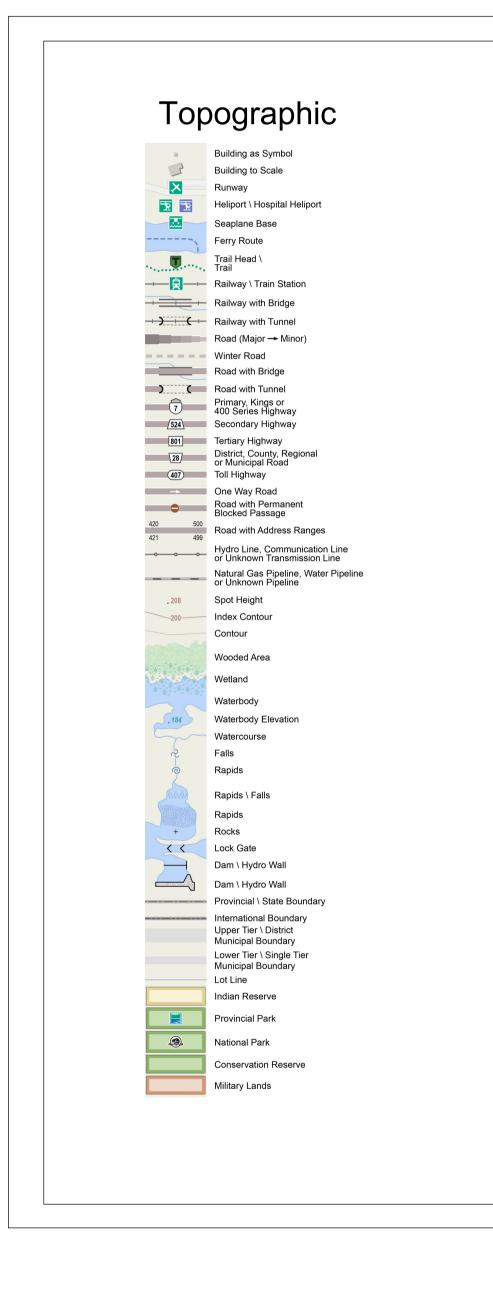
Additional information may also be obtained through the local Land Titles or Registry Office, or the Ministry of Natural Resources and Forestry. The information shown is derived from digital data available in the Provincial Mining Recorders' Office at the time of downloading from the Ministry of Northern Development and Mines web site.

© Queen's Printer for Ontario, 2016



Ontario Ministry of Northern Development and Mines Mining Lands Tenure Map

Township FLAVELLE Mining Division Larder Lake Land Registry TIMISKAMING MNRF District Office KIRKLAND LAKE



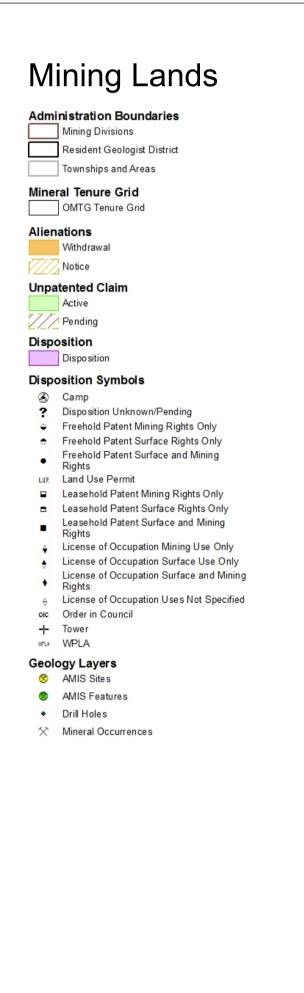
Scale 1:10,001

Map Datum: NAD 83



Date / Time of Issue: Mon Apr 11, 15:06:32 EST 2016

Administrative Districts



1.3 km

Projection: Web Mercator