

LEGEND

- Rainy River Resources/
Western Warrior Resources
JV Property Boundary
- Powerline (mapped)
- Interpreted Faults
- Roads (mapped)
- New Occurrences,
Existing Shaft
- Samples (collected by RRR)
Samples (collected by Stares)

Outcrops (mapped)

- Diorite
- Diabase
- Mafic Volcanics
- Metaseds
- Gabbro
- Synogranites
- Felsic Dikes
- Monzogranite

Interpreted Contacts

- Diorite
- Mafic Volcanics
- Metasediments
- Diabase
- Gabbro
- Felsic Dike
- Synogranite
- Monzogranite

CRM 20k Topographical Features

- River, Stream
- Lake
- Wetland, Swamp

N
W E
S

0 500 1000
Meters

Scale: 1:20,000
Calculated Magnetic
Declination: 0°37' East

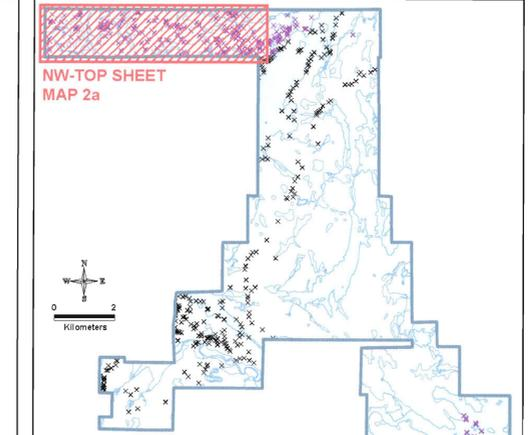
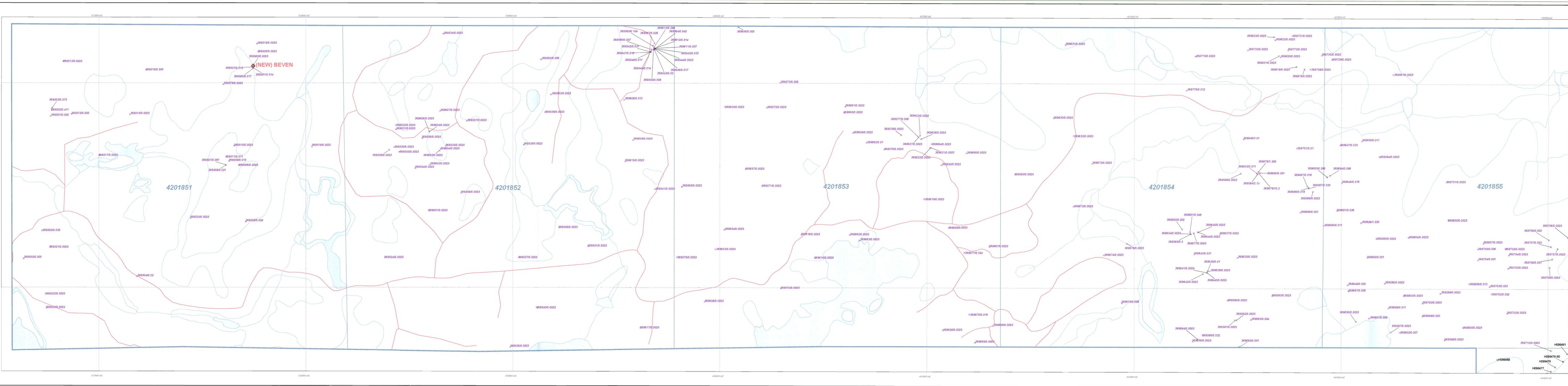
Map 1

Rainy River
RESOURCES LTD.

RAINY RIVER RESOURCES LTD.
Suite 303 - 1626 West 8th Avenue
Vancouver, BC V6J 1V4
Tel: 604.271.6900
Fax: 604.271.6999
Canadian Toll Free: 1-866-728-6900

**OFF LAKE JV PROJECT
MAPPING & SAMPLING
COMPILATION - Summer 2008**

DATE: October 2008	REV: 52C/13
SCALE: Scale: 1:20,000	DRAWN BY: Zone 14 Geoinfo Solutions Inc.
DATA: NAD 83, Zone 15	COMMENTS: All field mapping data provided by A. Rowat, Project Geologist, Sept-Oct 2008
FILE NAME: JV Report_Map1_FieldWork.WOR	



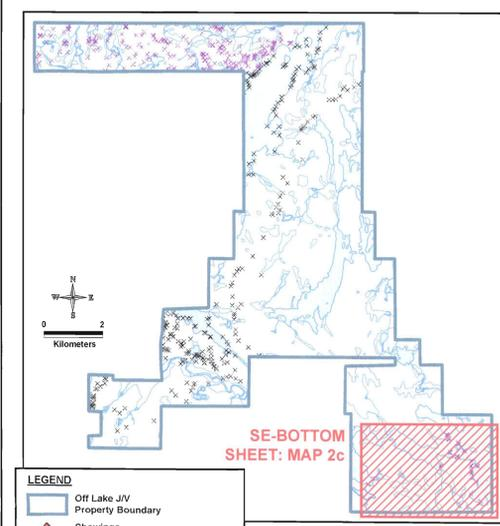
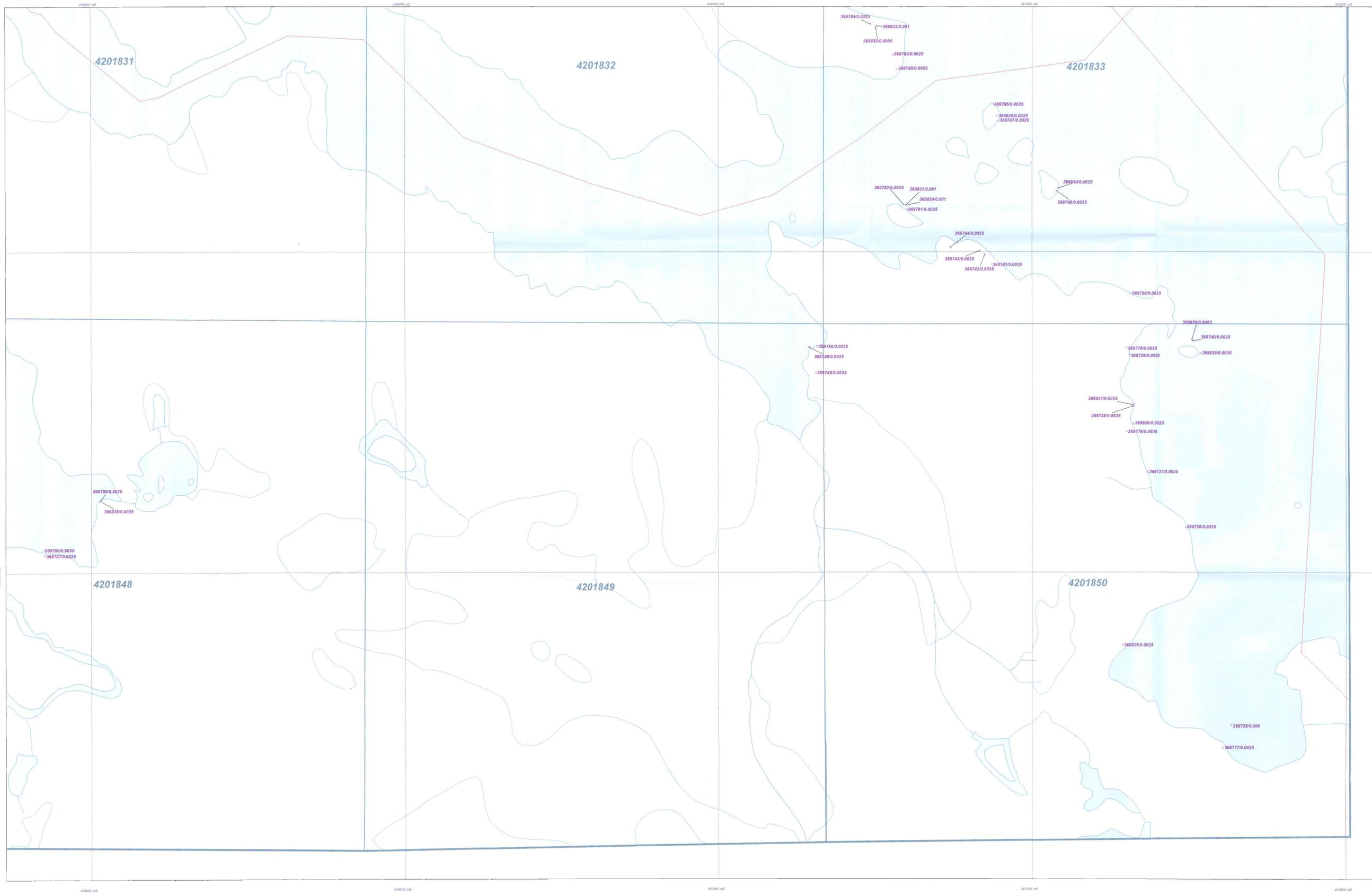
LEGEND

- Off Lake JV Property Boundary
- Showings
- STARES Samples: Number/Au ppm (Au detection limit is 0.0025 ppm)
- RRR Samples: Number/Au ppm (Au detection limit: 0.0025 ppm)
- Trails
- Roads
- Rivers, Streams
- Lakes
- Wetland

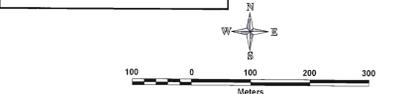
Scale: 1:5,000
 Calculated Magnetic Declination: 0°37' East
 MAP 2a

Rainy River
 BRIDGES & LTD.
 RAINY RIVER RESOURCES LTD.
 Suite 303 - 1620 West 8th Avenue
 Vancouver, BC V6J 1V4
 Tel: 604.731.8900
 Fax: 604.731.6269
 Canadian Toll Free: 1-866-738-6900

OFF LAKE JV PROJECT SAMPLES & Au ASSAYS NW-TOP SHEET	
DATE: October 2008	ATS: 52C/13
SCALE: Scale: 1:5,000	DRAWN BY: Zone 14 Geoinfo Solutions Inc.
DATUM: NAD 83, Zone 15	COMMENTS: All field mapping data provided by A. Reul, Project Geologist, Sept-Oct 2008
FILE NAME: JV Report_Map2+_Samples.WOR	



- LEGEND**
- Off Lake J/V Property Boundary
 - Showings 36756/0.002
 - STARES Samples: Number/Au ppm (Au detection limit is 0.0025 ppm)
 - RRR Samples: Number/Au ppm (Au detection limit: 0.0025 ppm)
 - Trails
 - Roads
 - Rivers, Streams
 - Lakes
 - Wetland



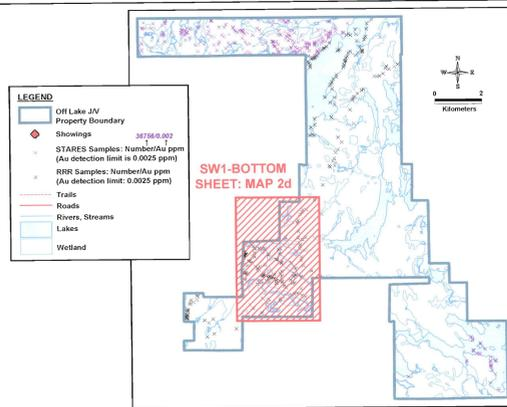
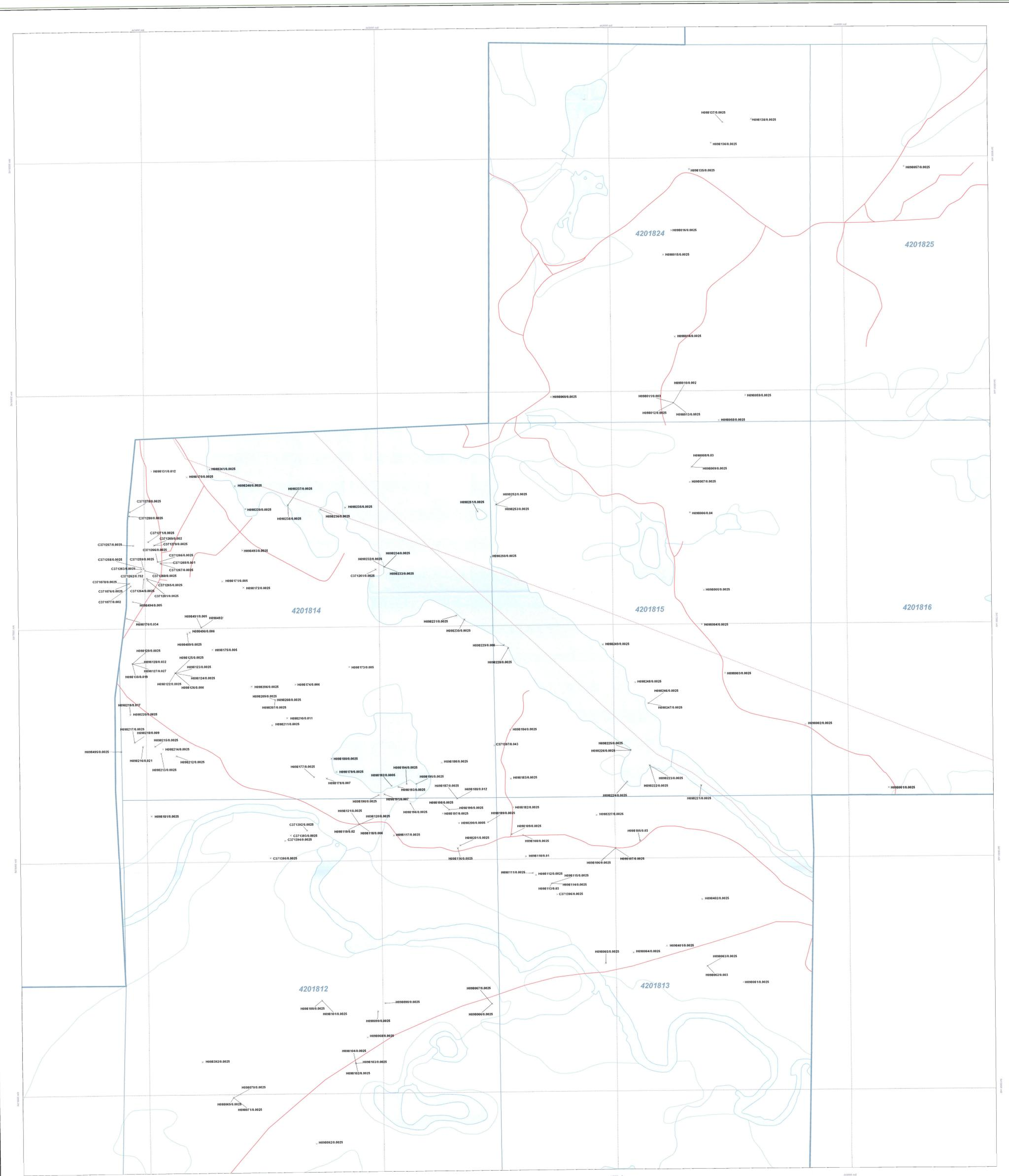
Scale: 1:5,000
 Calculated Magnetic Declination: 0°37' East



RAINY RIVER RESOURCES LTD.
 Suite 305 - 1520 West 8th Avenue
 Vancouver, BC V6J 1V4
 Tel: 604.731.8900
 Fax: 604.731.8909
 Canadian Toll Free: 1-866-738-6900

**OFF LAKE J/V PROJECT
 SAMPLES & Au ASSAYS
 SE-BOTTOM SHEET**

DATE: October 2008	MTS: 52C/13
SCALE: Scale: 1:5,000	DRAWN BY: Zone 14 GeolInfo Solutions Inc.
DATUM: NAD 83, Zone 15	COMMENTS: All field mapping data provided by A. Raouf, Project Geologist; Sept-Oct 2008
FILE NAME: JV Report_Map2+_Samples.WOR	



MAP 2d

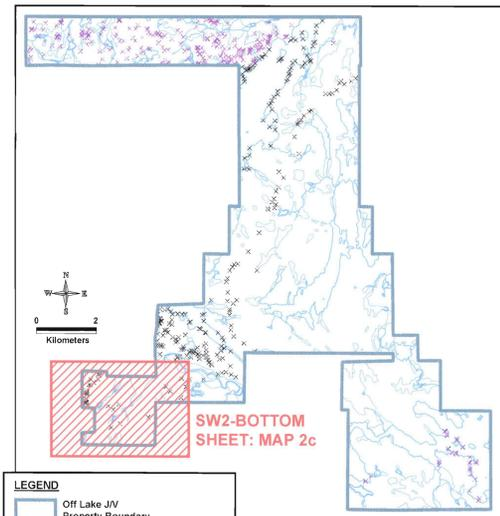
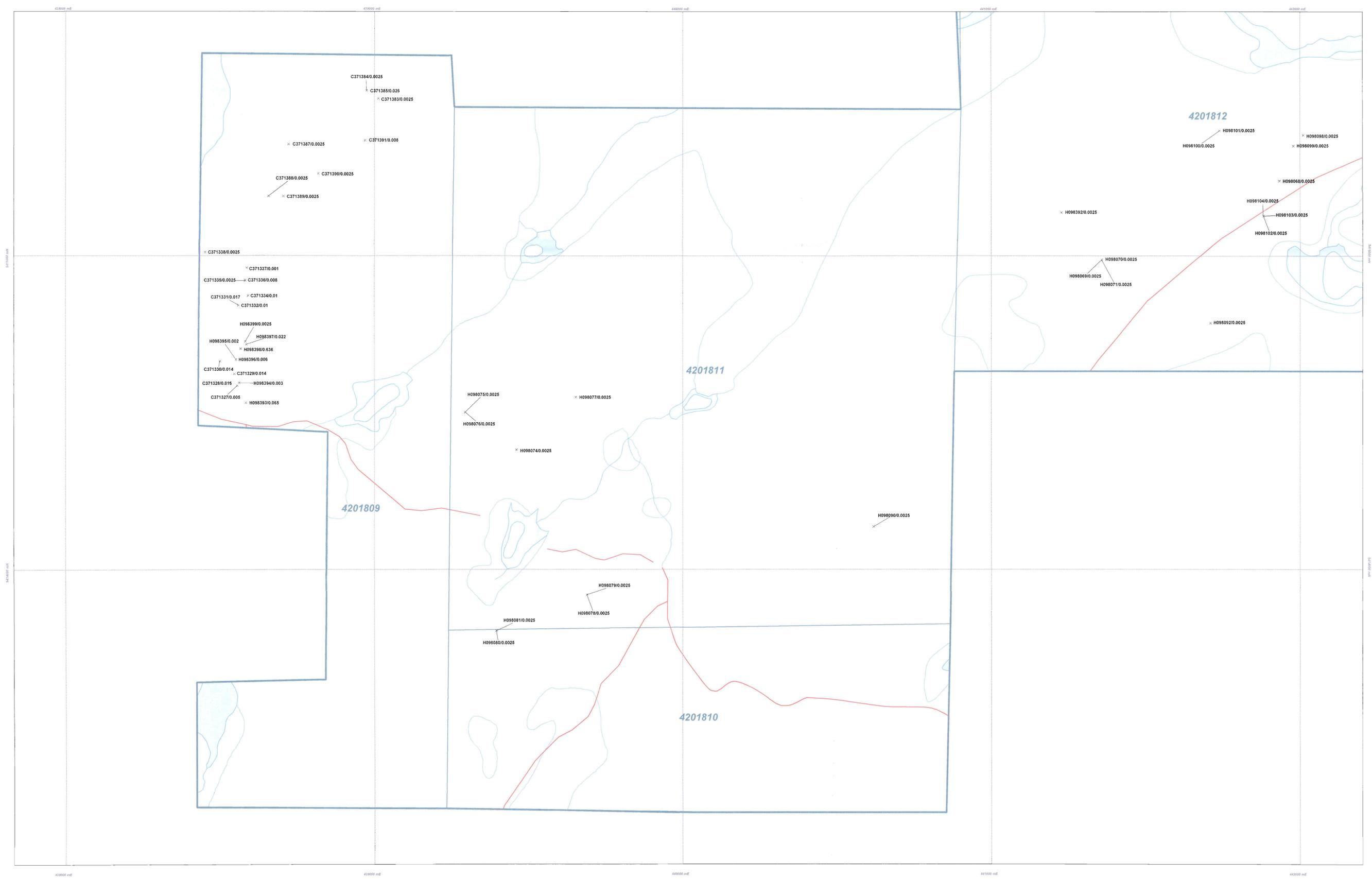
Scale: 1:5,000
Calculated Magnetic Declination: 0°37' East

RainyRiver
RESOURCES LTD.

RAINY RIVER RESOURCES LTD.
 Suite 303 - 1620 West 85th Avenue
 Vancouver, BC V6J 1K4
 Tel: 604 271 6500
 Fax: 604 271 6599
 Canadian Toll Free: 1-866-238-8000

**OFF LAKE J/V PROJECT
SAMPLES & Au ASSAYS
SW1-BOTTOM SHEET**

DATE: October 2008	SITE: 52C/13
SCALE: 1:5,000	CLIENT: Zone 14 Geolinfo Solutions Inc.
DATA: NAD 83, Zone 15	COMMENTS: All field mapping data provided by A. Ross, Project Geologist, Sept/Oct 2008
FILE NAME: JV_Report_Map2+_Samples.WOR	



- LEGEND**
- Off Lake JV Property Boundary
 - Showings 36756/0.002
 - STARES Samples: Number/Au ppm (Au detection limit is 0.0025 ppm)
 - RRR Samples: Number/Au ppm (Au detection limit: 0.0025 ppm)
 - Trails
 - Roads
 - Rivers, Streams
 - Lakes
 - Wetland

Scale: 1:5,000
 Calculated Magnetic Declination: 0°37' East

Rainy River Resources Ltd.
 RAINY RIVER RESOURCES LTD.
 Suite 303 - 1520 West 8th Avenue
 Vancouver, BC V6J 1V4
 Tel: 604.731.6900
 Fax: 604.731.6999
 Canadian Toll Free: 1-866-738-6900

OFF LAKE JV PROJECT SAMPLES & Au ASSAYS SW2-BOTTOM SHEET

DATE: October 2008	NFS: 52C/13
SCALE: Scale: 1:5,000	DRAWN BY: Zone 14 GeoInfo Solutions Inc.
DATUM: NAD 83, Zone 15	COMMENT: All field mapping data provided by A. Raul, Project Geologist: Sept-Oct 2008
FILE NAME: JV Report_Map2+Samples.WOR	