We are committed to providing <u>accessible customer service</u>. If you need accessible formats or communications supports, please <u>contact us</u>.

Nous tenons à améliorer <u>l'accessibilité des services à la clientèle</u>. Si vous avez besoin de formats accessibles ou d'aide à la communication, veuillez <u>nous contacter</u>.



Prospecting Report On The

Sheppard Group Claims 4203306 and 4216910

Aylmer Township, Sudbury, Ontario September 19, 2016

F. Delabbio, P.Eng.



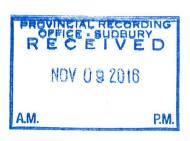
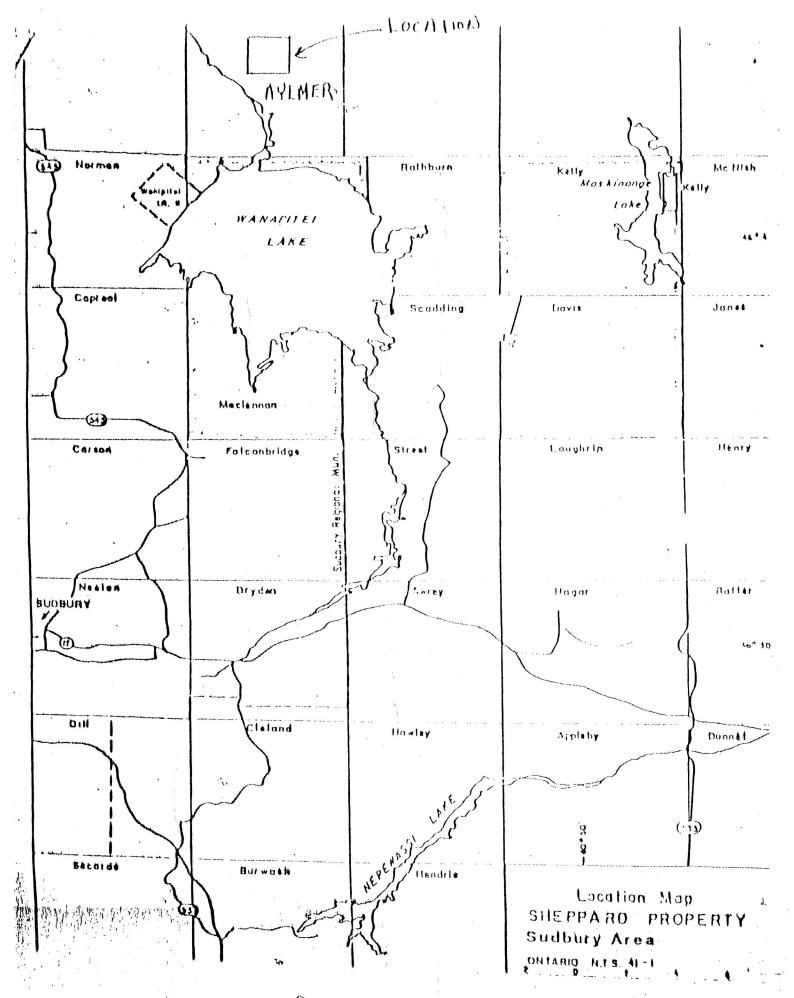


TABLE OF CONTENTS

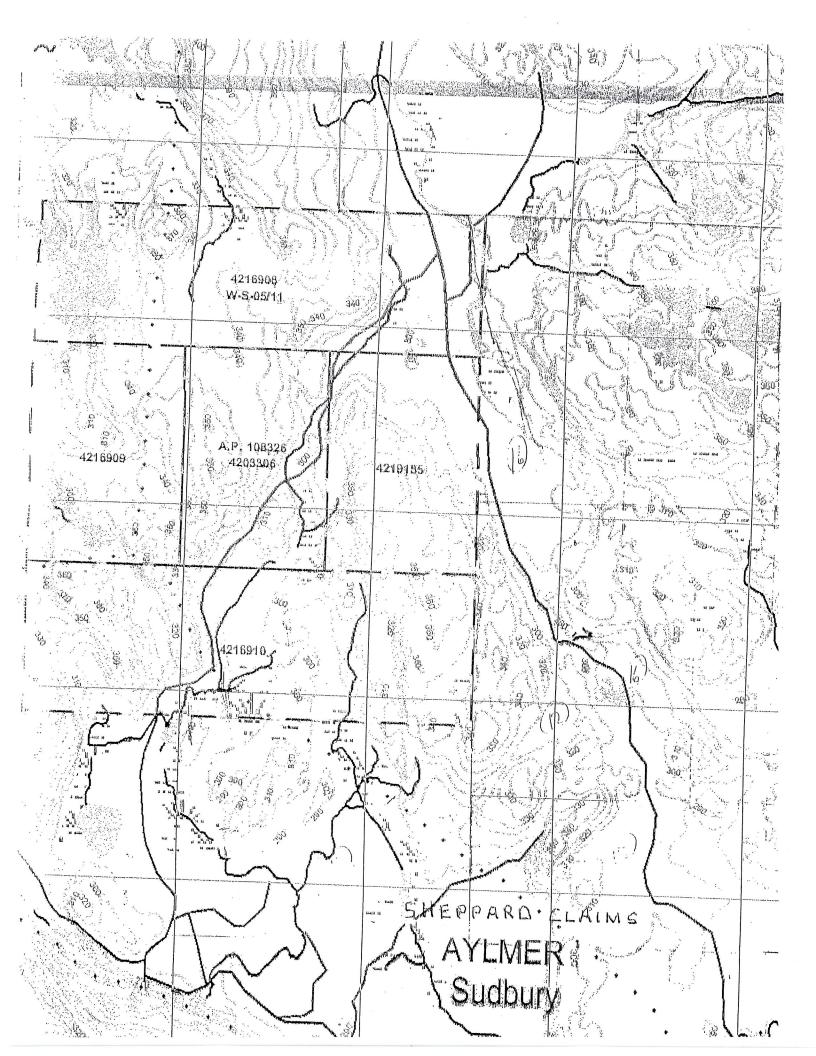
Location and Access	1
Location Map	2
Claim Map	3
Work Log (Sept. 19, 2016)	4 & 4a
Preamble	5
Sample & Prospecting Location Map	6
Assay & Bill	7, 7a
List of Workers	8

LOCATION AND ACCESS

Aylmer Township is located north of Lake Wanapitei, Sudbury Mining Division. Access to the mining claims in Aylmer Township is via Highway 545 North of Capreol and onto the Portelance Road. You travel north for 18 km after the turnoff for the Wanapitei First Nation. You then leave the Portelance Road and turn South over the bridge of the Wanapitei River onto the Poupore Road. You travel on the Poupore Road for 11 km to 13 km to access the claims in difference areas.



(...



OB HYLMER MINKRALIZED PARTY CHIEF F. Delaphio WEATHER 22° SUNNY.

Job: Aylmer

Date: September 19, 2016

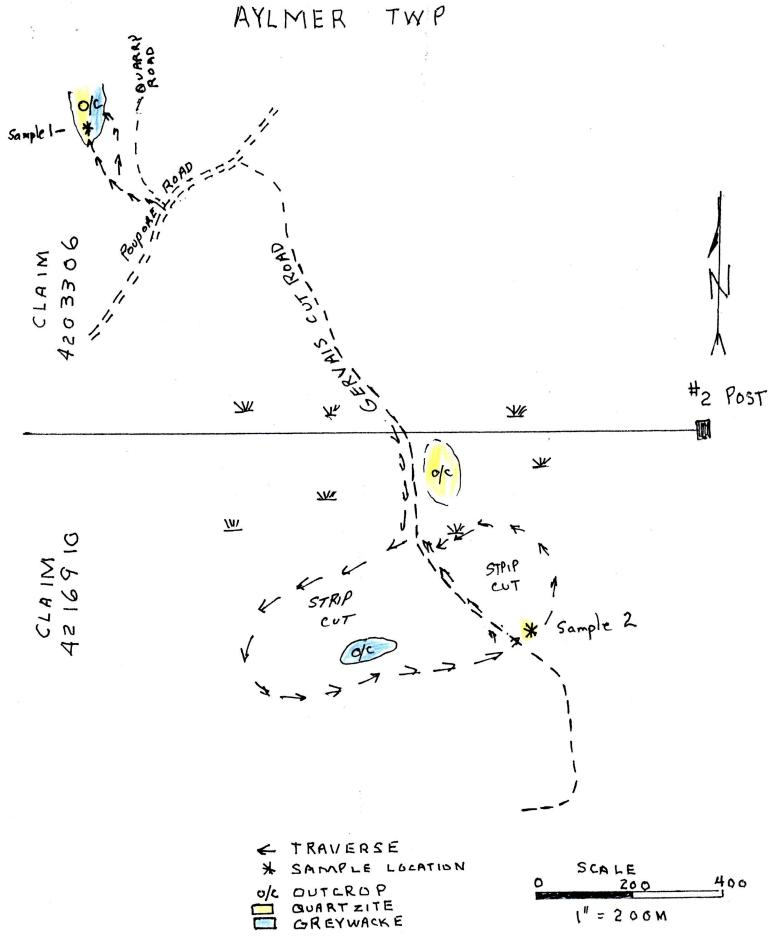
Picked up Tom and we travelled up to prospect, sample and map on claims 4203306 and 4216910. We first prospected on a hill in the SW corner of 4203306 and the hill half quartzite and half grey wacke. Took a sample of mineralized quartzite while travelling in this area. I came across a trench filled in with debris and metal barrel hoops. We will return here with shovels and clean the trench. We prospected a large area that had been strip cut and found a mineralized quartzite showing that was sampled.

Party Chief: Fred Delabbio

Weather: 22 degrees, Sunny

Preamble

We prospected an area South West of our main showing on 4203306. We have not covered this area before due to the steep terrain. This high outcrop is half quartzite and half grey wacke. In part of our transit we encountered a number of old trenches with barrel hoops sticking out of them. We will return with shovels and try and expose what they are doing as it is all over burden. We then crossed the swap on the Gervais Road to where they have strip cut. The going is very tough because the trash left behind. We found a showing of quartzite that we sampled.



F.Delabbio OCT 2016



1 Presley St., P.O. Box 699 Cobalt, ON P0J 1C0

PH: (705) 679-5500 FAX: (705) 679-5519

ASSAY CERTIFICATE #: 23044

CLIENT: Fred Delabio

Date of Issue: October 28, 2016

Job #: 0-247

Sample Description: Rocks

Shipment Date: September 28, 2016

QD28 Certificate of Analysis Apr 2012 Rev (3)

Sample #	Au Oz/ton	Au g/tonne
1	<.001	<.03
2	<.001	<.03
L		

Std OxK 119	0.108	3.703	2 Rocks
Blank	<.001	<.03	

Assayer:



Invoice

Date	Invoice #
11/3/2016	3980

Date		Invoice #	
	11/3/2016	3980	

Project / P.O.#	Job#
(Sept. 28/16)	0-247

1 Presley St, P.O. Box 699, Cobalt, Ontario, Canada P0J 1C0 Tel: (705) 679-5500 • Fax: (705) 679-5519 Email: info@polymetinc.com Website: www.polymetinc.com

Invoice To Fred Delabio 2355 LaSalle Blvd. Sudbury, ON P3A 2A9

Qty	Description		Rate	Amount
2 2	Assay Certificate # 23044 - Rock Sample Sample Preps Fire Assays for Gold	e Analysis	7.00 13.00	14.00 26.00
	×			3 ₀
			- a	
		, "		
		e		
		Subtotal		Q.1.D. 10.00
		HST (ON)@13.0%		CAD 40.00
		Total Tax		CAD 5.20 CAD 5.20
mo: All invoices are	due and payable in 15 days or 2% finance fees	will be added. Thank you	Total	CAD 45.20

GST/HST No.

891079824

Names and Signatures of workers

Tom Sheppard

Jim Jackson

Fred Delabbio

Blaine Olivier

B. L. Montgomery

Joe Church

Nancy Delabbio

Dr. G. Courtin

Ald he Contr