



31L13SE0006 11 FLETT

010

Diamond Drilling

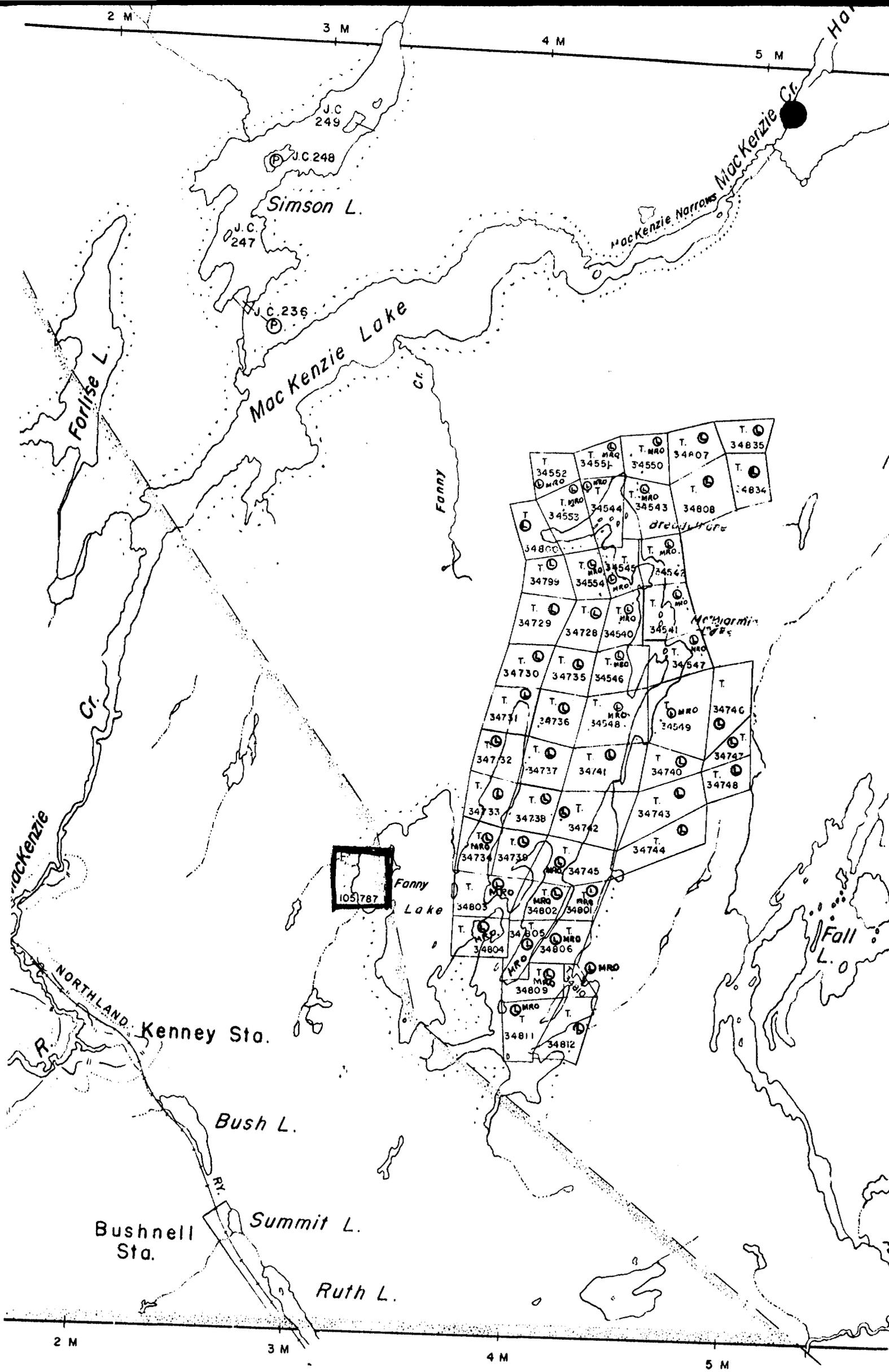
Township of FLETT

Report No 11

Work performed by: W.H. Nichol

Claim No	Hole No	Footage	Date	Note
T 45962	1	85.0'	Oct/59	
L 105787 (restaking of	70-1	92.0'	Mar/70	
T 45962)	71-1	125.0'	Mar/71	
	72-1	162.0'	Feb/72	

Notes: 52/70  
36/71  
36/72



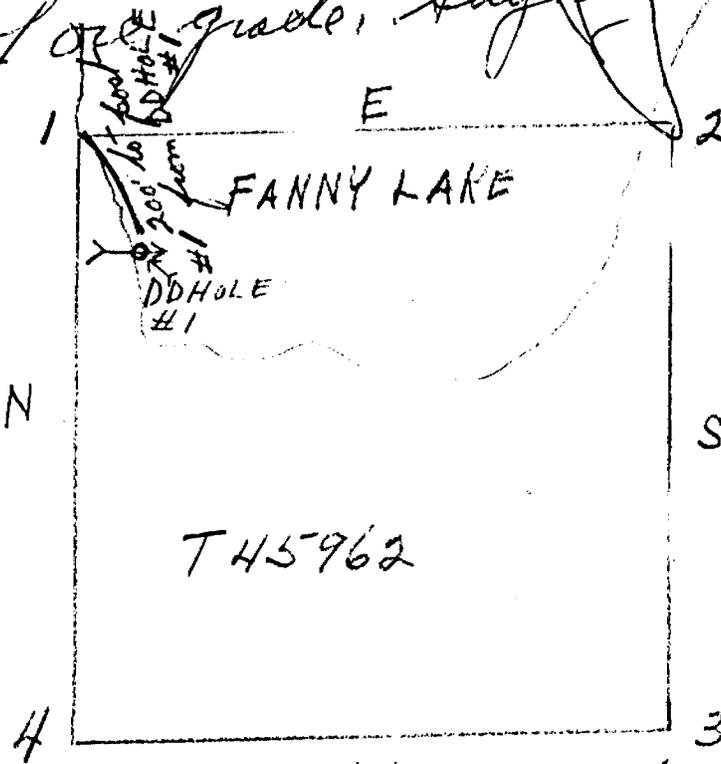
# W. H. NICHOL

Lumber & Building Contractor  
NORTH BAY, ONTARIO

Sept 10/59

Report of diamond drilling results on claim  
# T 45962. Flett Dwp.

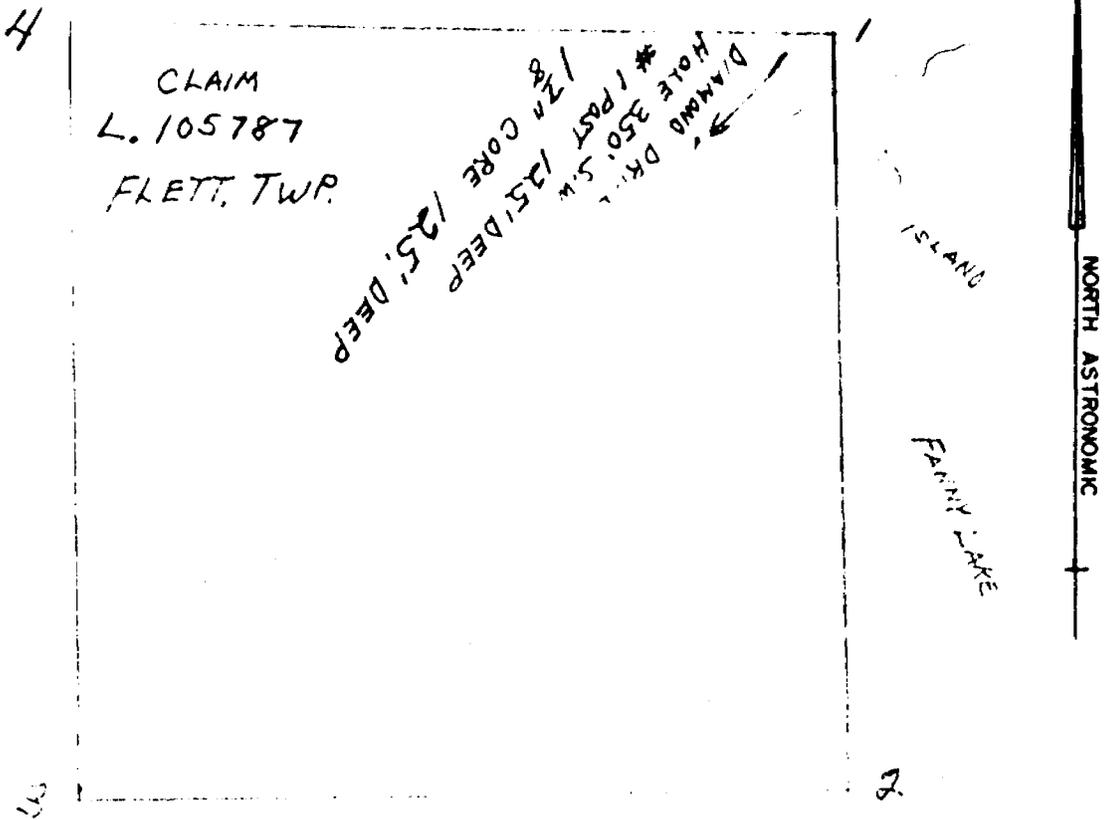
Hole #1. From 1 foot to 22' granite formation  
with quartz stringers mineralized with magnetite  
22' feet to 25 feet quartz stringers in granite  
formation. weak reading on Geiger counter  
not of ore grade. Slightly radioactive



Signed M. Quirk

GROUP SKETCH

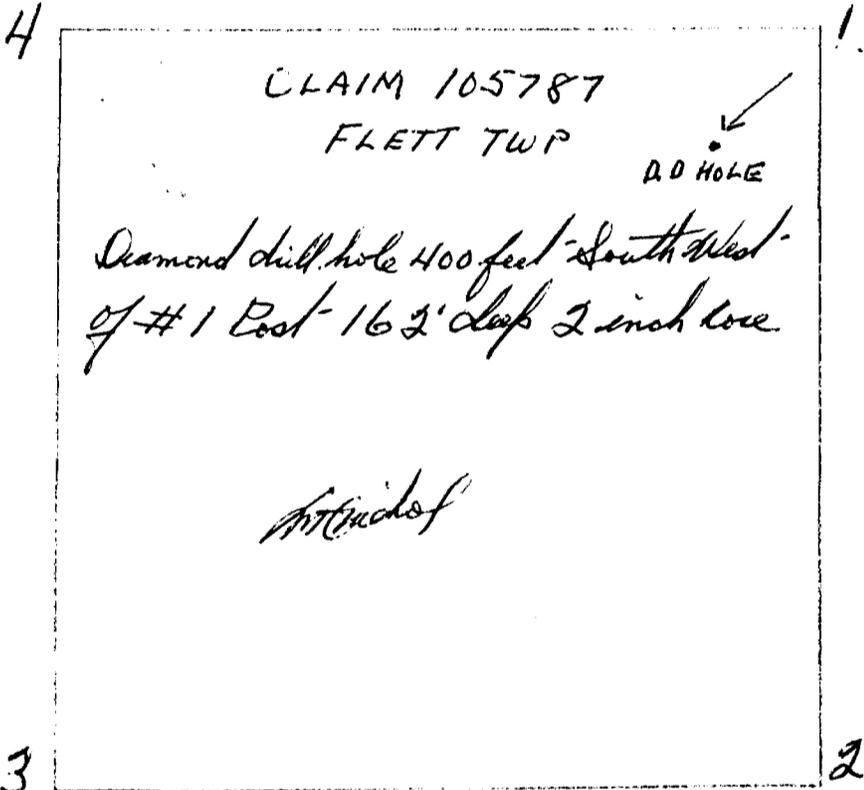
NOT TO BE USED FOR MORE THAN 18 CLAIMS



# 36/01 Flett Jeep  
W. H. Nichol



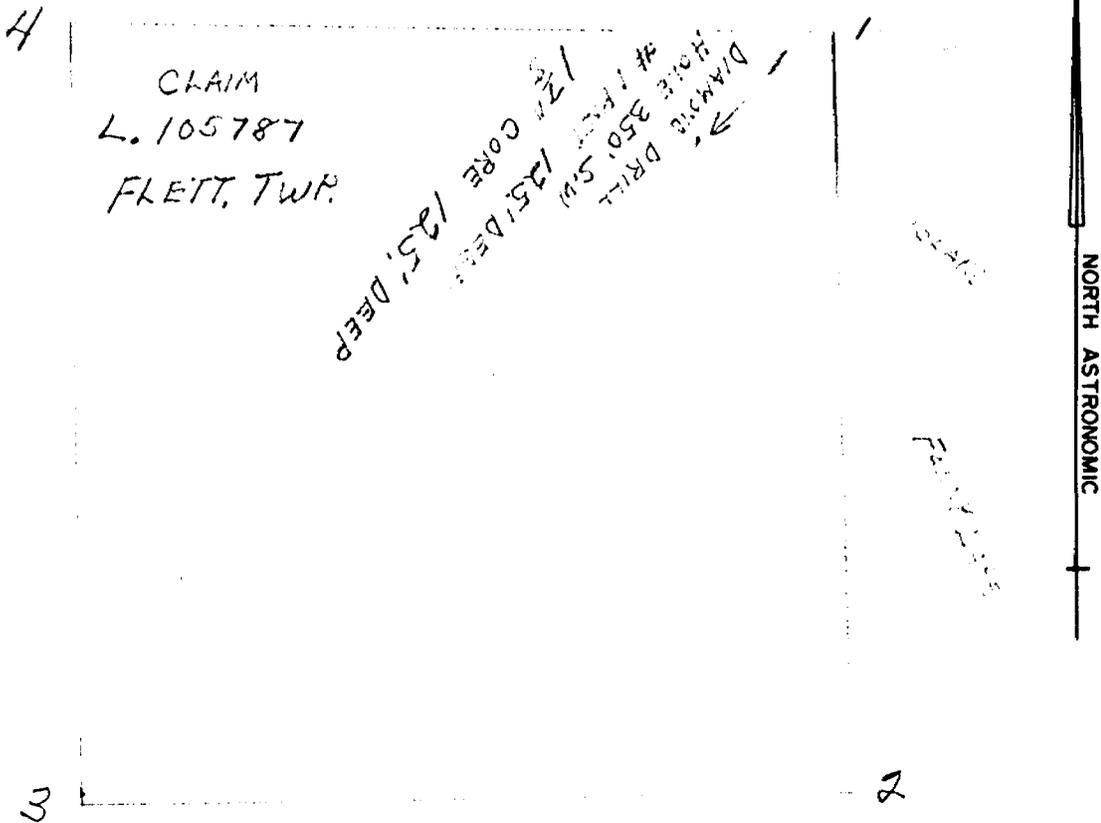
N





GROUP SKETCH

NOT TO BE USED FOR MORE THAN 18 CLAIMS



SCALE: 1 INCH = 1320 FEET  
(20 CHAINS)

SHOW ALL CLAIM LINES, POSTS, DISTANCE BETWEEN POSTS, TIE ONS, WATER, WITNESS DISTANCES, HYDRO LINES, ROADS, RAILROADS, BUILDINGS, THAT ARE APPLICABLE.

Mar 17 1971  
DATE

*[Signature]*  
SIGNATURE

