010



DIAMOND DRILLING

TOWNSHIP:

ASQUITH

REPORT NO:

42

WORK PERFORMED FOR: ROY ANNETT

RECORDED HOLDER: SAME AS ABOVE [x]

: OTHER []

CLAIM NO.	HOLE NO.	<u>FOOTAGE</u>	DATE	NOTE
L 1049029	GP89-1	3901	Sept/90	(1)

NOTES: (1) W9008.748, filed April/91

(P
C	ntario

THE MINING ACT - MINISTRY OF NATURAL RESOURCES DIAMOND DRILLING LOG

Start a new page for every new hole, but fill in top portion of form only on first page for each hale.

FILL IN ON HOLE NO.

ANNETT F	EAGUSON PROSPE	COLLAR ELEVATION ELEVATION DATE LOGGED	BEARING OF HOLE TOTAL FOOTAG	GE DIP OF HOLE AT	LOCATION FIXED POI	OF HOLE	IN RELAT	ON TO A	MAP REFE	RENCE NO.	CLAIM NO. 6104902	4) Note
SEPT 29/89 EXPLORATION CO., OWNER OR OPTIONEE		Nov.1/90	Nov.1/90 J.L.TINDALE		LOCATION OF HOLE IN RELATION TO A FIXED POINT ON THE CLAIM 426' EAST & 680' Norm of No. 3 Post Claim L1049029			29	Chore	Town SM 7	SOFTE	
Roy Anna	テアア			ft					PROPERT		ETAGE	
FOOTAGE FROM TO	ROCK TYPE	Colour	DESCRIPTION grain size, texture, minerals, alteration	1, etc.	PLANAR FEATURE S ANGLE . F	CORE PECIMEN OOTAGE +	YOUR SAMPLE NUMBER	SAMPLE	FOOTAGE	SAMPLE LENGTH	ASSAYS +	
	Hele drilled		1989 and exte									
	390' during	pe-iod										
	109 of hol	e is comp	lete from coll	e~ cs								
	relassed on	Nov.1/90.										
0 14.0	Over burden											
		GO.O-B3.O G Foldapir suchi processively a biggly altered a moderately for	considered with the guest of the will the guest of the will the guest of the will the guest of t	phenocypta D The rock is saution 73.85 phinit and saution 73.85 phinit and saution K								
: Fee	Mofic Lalanic	Dork green, for	cto medium granded white granded white granded white granded g	orein lets								
	foliation hadding schistority	e 91.0 3" g-xy	dike e 450								See Assessment Work F	

DIAMOND DRILL RECORD

NAME OF PROPERTY GOLDEN PARTIES
HOLE NO. GP89-/ SHEET NO. Z

FOOTAGE		95999955			SAMP	LE		ASSAYS				
E	7-	DESCRIPTION	No.	%sulph ides		Footage	· · · · · · · · · · · · · · · · · · ·		1			
From	То			ides	from	to	total	 	 	-	 	
102.0	133.0	Dierite as above grading to ultamafic/peridatite type										
:		rock; medium to come grained; traces of pg-ite; Coorse						-				
		white staveing at 45° randomly distributed some										
j		exhibiting breeze phoses, others with stracks of										
		wide.										
133.0	157.0	Matachewan Dobove D.Ki; block w alivin								ļ.		
		phenoe-yetr; chilled edse; bute express to										
		be slicing along edge of dike.							1			
157.0	314.0	P. Ilowed intermediate Valences; green to green years										
		fine to medium grained; britle Freetward with										
		hoirline stereach infilling; massive with very minor							· ·			
		foliation @ 45°; minor 18.41 gto-cord weights										
·		often e 450 but also nondon to flot; pillow					1					
		schoper altoned to apidate, gtares to intilling;										İ
		with pym to cubes w wains; accessional fractures with yellowish sempentine, giz-can't infilling; minor										
		red hemetitu stein elong vom bo-dens; approvent										
		increase in freeture filling near and gratural;										
314.0	386.0	Amygdulaidal Busalt; Green + - dk.grean; fine gramed;						ľ				
		w white calcite and yallowish foldepen filled anygolula										
		et intervels The wealant scetion; yellow feldipor elusters										
		carbonita into 2" unde protest, banded querte			-							
		will heistine streams infillings;										

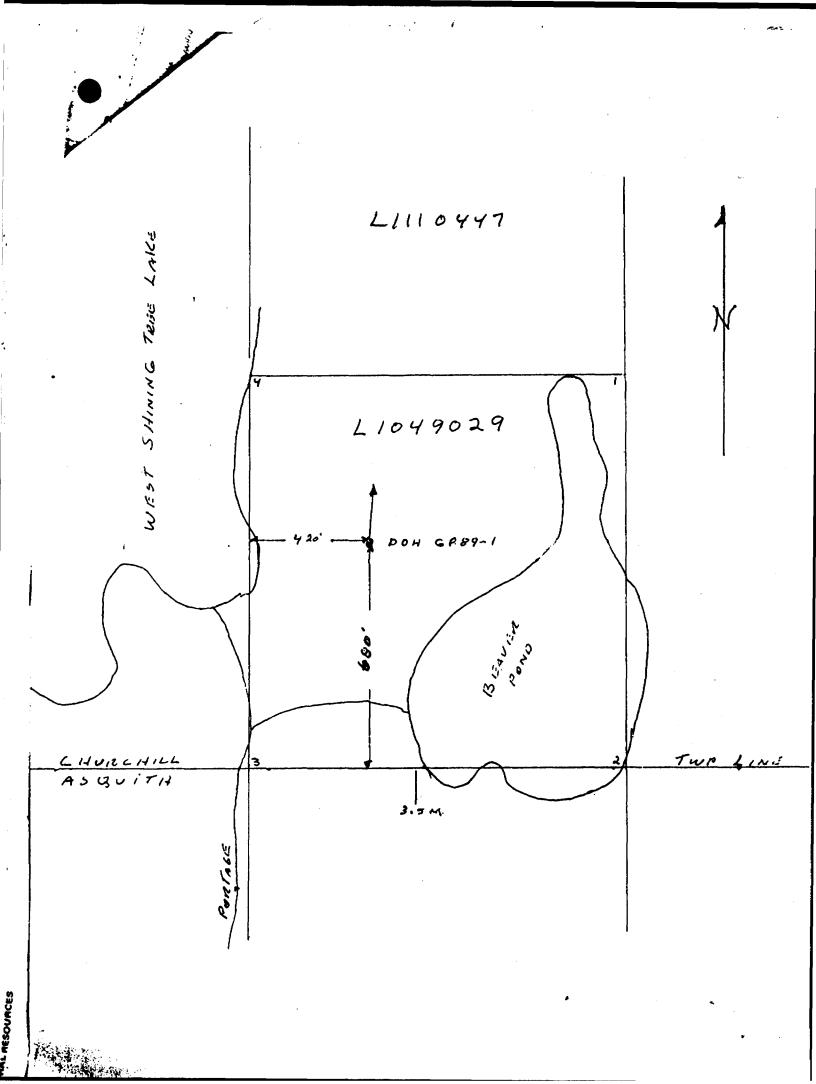
DIAMOND DRILL RECORD

NAME OF PROPERTY Golden PATAGE

HOLE NO. GP89-1 SHEET NO. 3

FOOTAGE	Ε	DESCRIPTION		SAMPLE . ASSAYS				•				
rom 1	То	DESCRIPTION	No.	%sulph ides	from	Footage to	total		Ţ			
		Minor scrpentine alteration along veining. Veina very from 900 to flat to core exist						_				
3e 39	70	MATREMENAN Dinbere - chilled, black, v.f. 5. ENO Hole e 390'								-		
		Logged by J. L. Tiva Dew, P. ENC, Georgess							١			
		J. L. TINDALE & ASSOCIATES INC. 907-110 Erskine Ave. Toronto, Ontario M4P 1Y4					·				•	

												•
		•									ig of the state of	



GP89-1 Mafic Valcanic Paridotite Diabose Dike Pillowed Mofic Vocc. & Intermediate Vola Amygduloidal Basolt Amery/Fenguson Paup. GOLDEN PORTHER GP. Secrima 6P89-1 DIA MANO DAMA HALE CHERRILL TOWNSHIP 140.1/30 1.50







Total No. of Days Claimed | Total No. of Days to be Claimed at a Future Date

900

W4000 \	i	requirement	is and the	reverse side of	this form for				
Mining Act		Report of	Work		et en		101	The same	
Name and Address of Recorded Holder ROYANNIE	75	RAV	101] 7	N 6 2	cenes Hat	
SHINING	Tr	LEE, O.	NT.	P	DM 2X	0	elephone No. 263	-20	
Summary of Distribution of Credit	is and Wo	rk Performance	-	and the second	<u> </u>		3.6. 4. C. F. 11 11 11 11 11 11 11 11 11 11 11 11 11	14:12	
Mining Division		Mining Claim	Work	N	dining Claim	Work	Mining Claim		
LARDIER LAIGE	Prefix	Number	Days Cr.	. Prefix	Number	Days C	r. Prefix	Numb	
LARDIER LAKE Township or Area Asquistle CAURCHILL TWY.		1049029	173						
Total Assessment Credits Claimed 288	1 2	1110447	55					, r.	
Type of Work Performed (Check one only)	- 4	1110456	60					 	
Manual Work									
Shaft Sinking Drifting or other Lateral Work					ONTARIO GE	LOGIC	AL SURVEY	1	
Mechanical equipment					/ ASSESS				
Power Stripping other than Manual (maximum credit allowed - 100 days					1	FFICE.			
per claim) Diamond or other Core drilling					FEB	12	991		
Core Specimens								ł	

From: 6/9/90 To:		288	288	Future Date				
	All the work was performed on Mining Claim(*): Indicate no. of days performed on each claim. * (See note No. 1 on reverse side)	Mining Claim No. of Days Mining Claim L 1049029 288	No. of Days Mining Claim	No. of Days Mining Claim	No. of Days			
	Mining Claim No. of Days Mining Claim No. of Days	Mining Claim No. of Days Mining Claim	No. of Days Mining Claim	No. of Days Mining Claim	No. of Days			

Total No. of Days Performed

Required Information eg. type of equipment, Names, Addresses, etc. (See Table on reverse side) If space below is insufficient, attach schedules with required information and location sketches IEX (15/16") CORE DRILLED WITH J.K.S. WINKE GWISDALL BY R. ANNETT, SHIMING THEE, OUT. POM 2X0 & R. FERGUSON MATACHEWAN, ONT PORINIO

Certification of Beneficial Interest * (See Note No. 2 on reverse side)		
I hereby certify that, at the time the work was performed, the claims covered in this report of work were recorded in the current recorded holder's name or held under a beneficial interest by the current recorded holder.	Date 28/12/90	Recorded Holder or Agent (Signature) R.B. Burguenn ust.
Certification Verifying Report of Work		
I hereby certify that I have a personal and intimate knowledge of the facts set or witnessed same during and/or after its completion and the annexed report is	forth in the Report of W	ork annexed hereto, having performed the work
Name and Address of Person Certifying R. B. FENGUSON, MATACHIEWA,	M. ONT.	POIC / NAB
	16	De altre d De Milanatura

Telephone No.

565-2375

For Office Use Only


Work Assignments Received Stamp RECEIVED LARDER LAKE MINING DIVISION Roy annext 115 L1049029 3810 DEC 28 127J TIME 1:10 pm

28/12/90



Nonhern Development and Mines

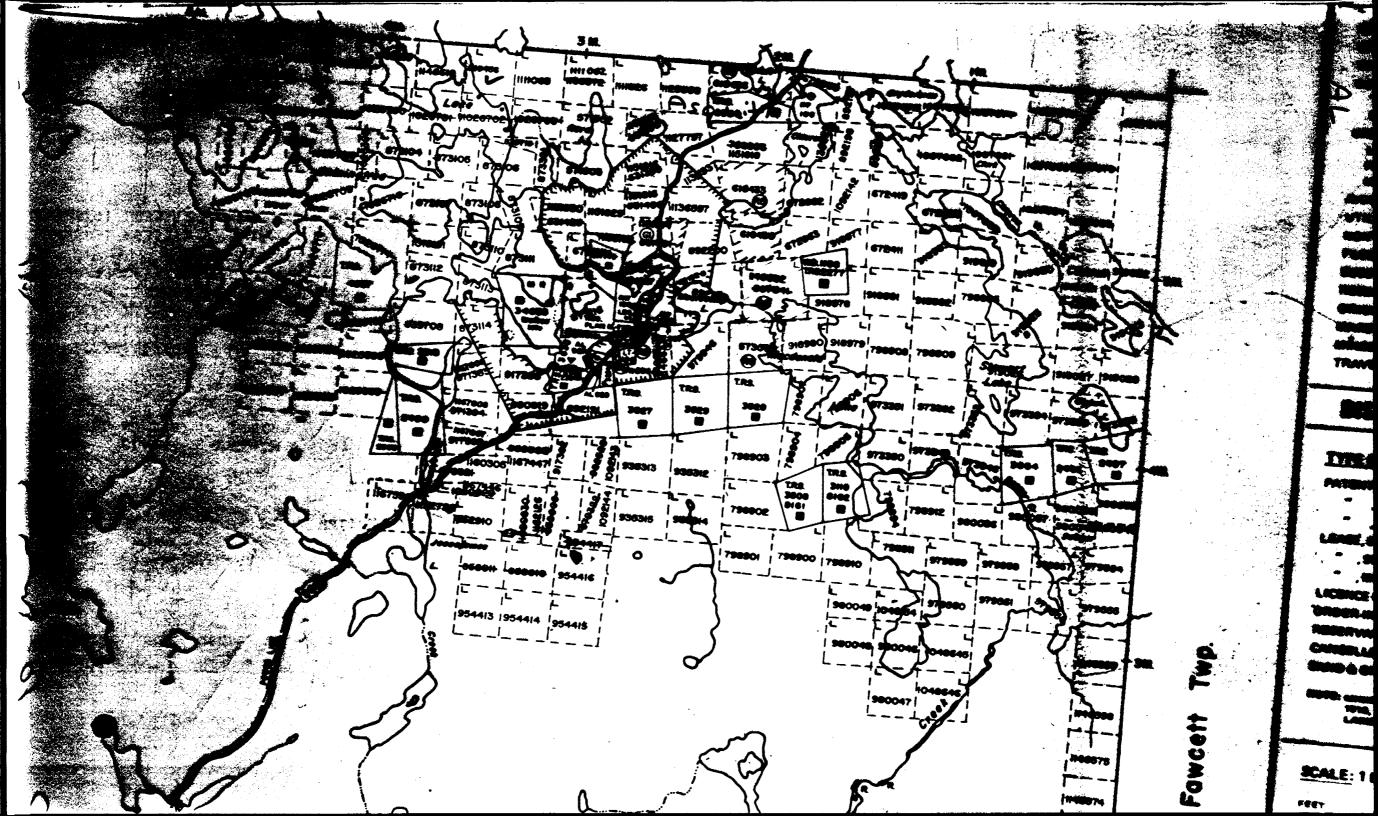
of Work



type of work to be recorded (see table below).

For Geo-technical work use form no. 1362 "Report of Work (Geological, Geophysical, Geochemical and Eugenditures)."

Onario		1 443	000	AND AND	3	Expendit	ures)",			
Name and Postal Address of							Prospector's L	ioence Ne.		
ROY JAN	VETT_	190 (1	nn 22	PA 1	- 10		163	157	~~~~~	
BOX 101 5	_	VE TO	- A	Ou	T. POM	• • •	A			
Summary of Work Perform	nance and Di	stribution of Cred	its		· 7-0 K4					
Total Work Days Cr. claimed	i	Mining Cleim	Work		dining Claim	Work		Cleim	Work	
102	Profix	Number	Deve Cr.	Profix	Number	Deye &.	Profix	Number	Days Cr	
for Performence of the follow work. (Check one only)	ving 4	1049029	I .						- 	
Menuel Work		1110447	25			- 				
Sheft Sinking Drifting of Other Lateral Work.	DF .	1110448								
Compressed Air, other Power driven or mechanical equip.		1110449	25		·	 		<u> </u>	-	
Power Stripping						 			1	
Diamond or other Core	•		 							
Land Survey		<u>,</u>	 			 			 	
All the work was performed a	on Mining Clair	m(s): 2 10	1902	9		-L				
Required Information eg:	type of equi	ipment, Names, A	ddresses,	etc. (Se	Table Below)					
1 - 15/	, 11			•		. ,				
1EX 15/1	, Co	RE DI	2,22	ING	, 10.	ζ'		,		
1										
						•			-	
-1										
Work away	nment	-								
12 10-19029 Roy anne						•				
Roy anne	x 7	5 392	5					•		
0										
					27/3	190	Recorded Hold	•	-	
Certification Verifying Rep	port of Work				2//3	790	KB IN	gum	agr.	
I hereby certify that I have	a personal and					Vork annex	ed hereto, havin	g performed t	the work	
or witnessed same during a Name and Postal Address of P			ennexed rep	ort is tru	l.					
'RB Fing			15/ 18 M	1 5%						
		and the second s			Logid Car (IIIa)	7-	Certifled by (S	_		
MATACH EWA Table of Information/Atta	M. OM	T Boll 1	110		27/3/	90	KB:	May	sen	
					nes intermedia (Co			A 1120	ments	
Type of Work	Spe	cific Information pa	· (Aba	- 0	her information (Co		or more (ypes)	Accept		
Manual Work		Nil				ad man ::# :	nade-med			
Shaft Sinking, Drifting or other Lateral Work		1 1		m	mes and addresses anual work/operate	ed equipme	nt, together		ed to show	
Compressed air, other power driven or mechanical equip.	Type of equi	ipment			ith dates and hours	or employs	nent.	extent of relation to	work in	
Power Stripping	Note: Proof	pment and amount of actual cost must ys of recording.		14	ames and addresses gether with dates w			nearest cla	um provid	
Diamond or other core drilling	Signed core i	log showing; footage r and angles of holes			gether with cates w		, , , , , , , , , , , , , , , , , , ,	Work Sket above) in (
Land Survey	Name and ad	idress of Onterio lan	d surveyer.			NII		N	111	



Connough Asquith T