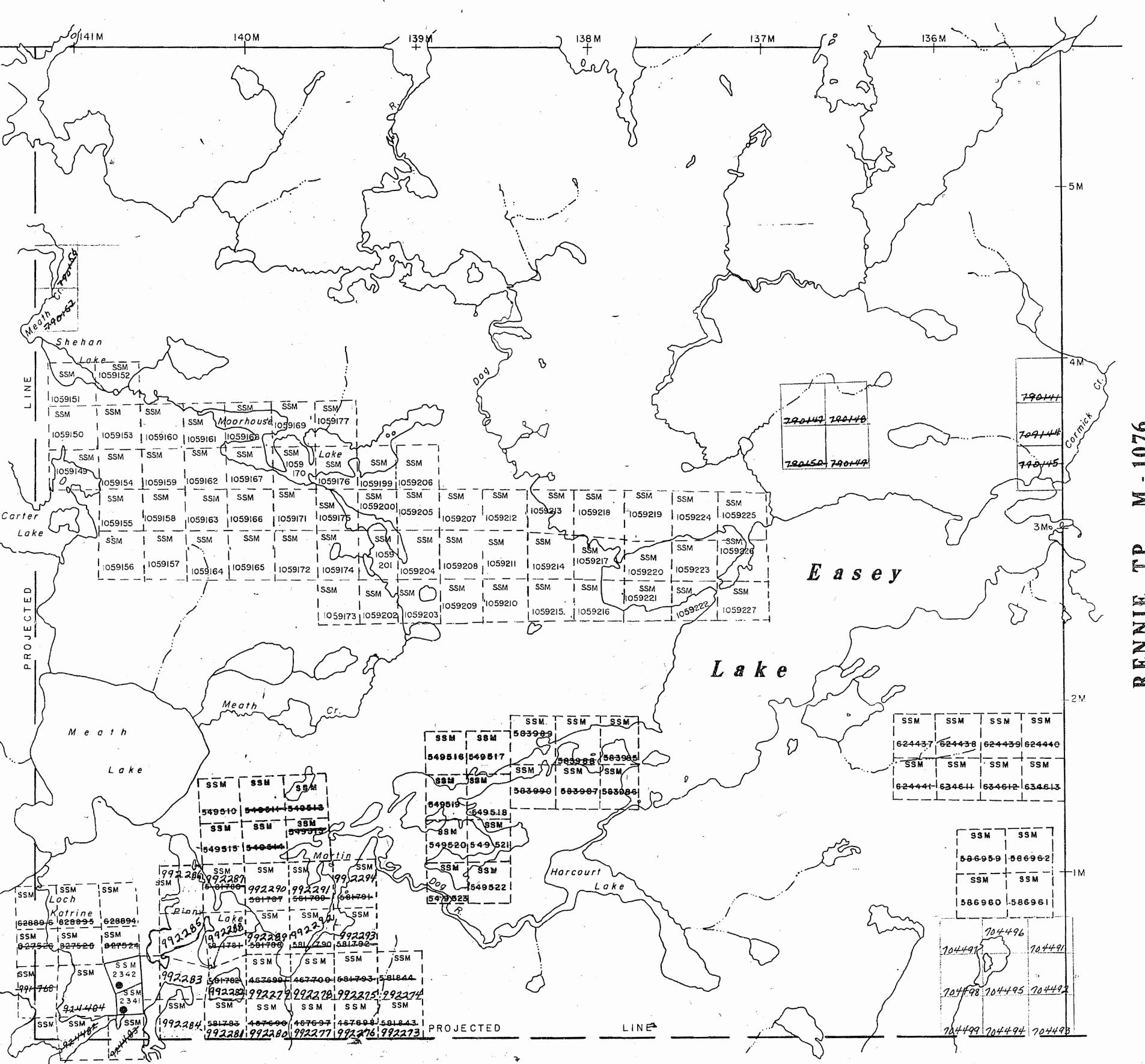
SYMBOL TYPE OF DOCUMENT PATENT, SURFACE & MINING RIGHTS _____ , SURFACE RIGHTS ONLY_____ 🖰 ", MINING RIGHTS ONLY LEASE, SURFACE & MINING RIGHTS ", SURFACE RIGHTS ONLY_____ " LICENCE OF OCCUPATION _____ RESERVATION _____ SAND & GRAVEL ________

NOTE: MINING RIGHTS IN PARCELS PATENTED PRIOR TO MAY 6, 1913, VESTED IN ORIGINAL PATENTEE BY THE PUBLIC

LANDS ACT, R.S.O. 1970, CHAP. 380, SEC. 63, SUBSEC 1.

DISPOSITION OF CROWN LANDS

ACTON TP. M - 1133



WEST TP. M - 1581

LEGEND

· · · · · · · · · · · · · · · · · · ·	
HIGHWAY AND ROUTE No.	estates Accessors
OTHER ROADS	10000
TRAILS	
SURVEYED LINES:	
TOWNSHIPS, BASE LINES, ETC.	
LOTS, MINING CLAIMS, PARCELS, ET	C. —
UNSURVEYED LINES:	
LOT LINES	
PARCEL BOUNDARY	
g MINING CLAIMS ETC.	
RAILWAY AND RIGHT OF WAY	+ + + =
UTILITY I IMES	→
NON FEEL WAIAL STREAM	
FLOODING OR FLOODING RIGHTS	********
SUBDIVISION OR COMPOSITE PLAN	
RESERVATIONS	
ORIGINAL SHORELINE	
MARSH OR MUSKEG	
MINES	
TRAVERSE MONUMENT	

NOTE

400' Surface Rights Reservation around all lakes and rivers.

SCALE: 1 INCH = 40 CHAINS

0 1000	2000	4000	6000	8000
0 200 METRES	100 (1 K)		2000 (2 KM)	:
	ACRES	HECT	ARES	
	40-,	1	6	

TOWNSHIP OF

MEATH

DISTRICT OF ALGOMA MINING DIVISION

SAULT STE. MARIE

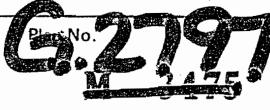


Ministry of Natural Resources

Surveys and

Branch

7th February 1979



DISPOSITION OF CROWN LANDS SYMBOL TYPE OF DOCUMENT PATENT, SURFACE & MINING RIGHTS _____ **ACTON TP.** M - 1133 ", SURFACE RIGHTS ONLY_____ " , MINING RIGHTS ONLY _____ LEASE, SURFACE & MINING RIGHTS_____ ", SURFACE RIGHTS ONLY..... ", MINING RIGHTS ONLY..... LICENCE OF OCCUPATION ORDER*IN-COUNCIL _____OC RESERVATION ______ ® CANCELLED _____ SAND & GRAVEL _____ NOTE: MINING RIGHTS IN PARCELS PATENTED PRIOR TO MAY 6, 1913, VESTED IN ORIGINAL PATENTEE BY THE PUBLIC LANDS ACT, R.S.O. 1970, CHAP. 380, SEC. 63, SUBSEC 1. E asey Lake Meath 624438 624439 624441 Lake 624441 634611 634692 63461 586959 586962 /Harcourt \ SSM FEB 2 7 1980 704498 704495 70449 467696 467697 467698 581843 PROJECTED WEST TP. M - 1581

· .	LEGEND		
	LEGEND		•
HIGHWAY AND R	OUTE No.		
OTHER ROADS		The state of the s	
TRAILS SURVEYED LINES	2.		
	ASE LINES, ETC.		
LOTS, MINING	CLAIMS, PARCELS, E	ГС. —	
UNSURVEYED LI	NES:		
PARCEL BOUN	DARY		
MINING CLAIM			
RAILWAY AND R	IGHT OF WAY	+	+ +
UTILITY LINES	CTDEAM		
NON-PERENNIAL	_OODING RIGHTS		
	COMPOSITE PLAN		
RESERVATIONS			
ORIGINAL SHORE	ELINE		*******
MARSH OR MUSK	EG	" " "	***
MINES TRAVERSE MONU	IMACNIT		χ. Χ.
THAVENSE WORK	JWEN 1		Ψ
	NOTE		
400' Surface 1	Piahto Posarvation	around all	lakos
and rivers.	Rights Reservation	i urouna an	lukes
did Fivers.			
·	· · · · · · · · · · · · · · · · · · ·		
	· · · · · · · · · · · · · · · · · · ·		
-			
_			
SCALE: 1 INCH	1 = 40 CHAINS		
SCALL. I INCI	I - 40 CHAINS		-
FEET 0 1000 2	2000 4000	6000	8000
0 200 METRES	1000 (1 KM)	2000	
METRES	·	(2 KM)	
	ACRES HECTA	RES	
	40 16		. '
	40 16		
		·	· · · · · · · · · · · · · · · · · · ·
TOWNSHIE	OF Ran	land.	Pul
IOMANGIIII	UI /Sept	laced . mylar Ma	rig
		mylar	-
Mh	CATH	11/10	irch
ene V etilik ejilika			
DISTRICT	OF		:
DISINIUI	UI'		

DISTRICT OF

ALGOMA

MINING DIVISION


SAULT STE. MARIE



Ministry of Natural Resources

Surveys and Mapping Branch

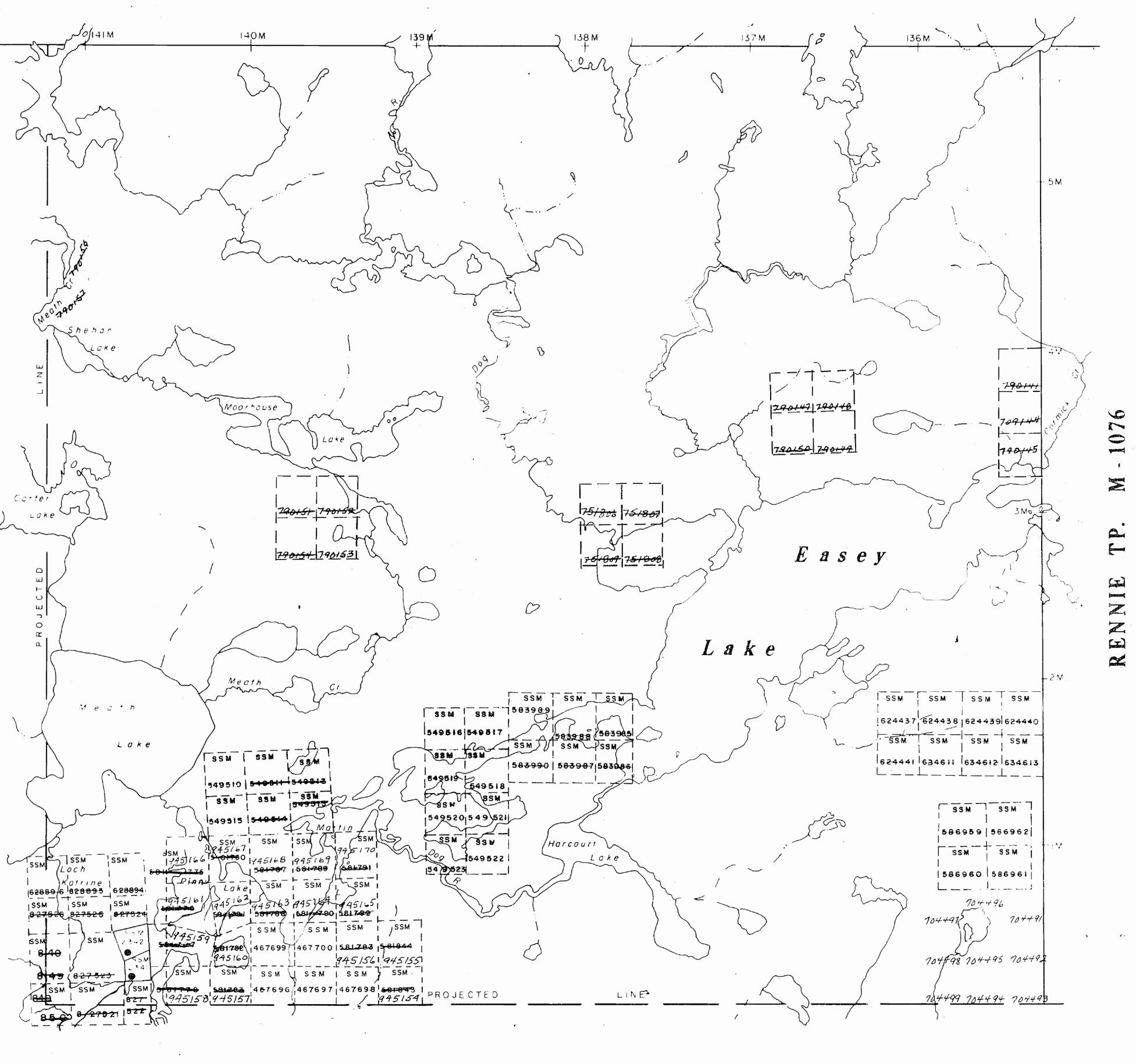
Date 7th February 1979



DISPOSITION OF CROWN LANDS TYPE OF DOCUMENT SYMBOL PATENT, SURFACE & MINING RIGHTS " , SURFACE RIGHTS ONLY..... ", MINING RIGHTS ONLY LEASE, SURFACE & MINING RIGHTS..... ", SURFACE RIGHTS ONLY..... ", MINING RIGHTS ONLY..... LICENCE OF OCCUPATION ORDER-IN-COUNCIL RESERVATION _____ CANCELLED SAND & GRAVEL NOTE: MINING RIGHTS IN PARCELS PATENTED PRIOR TO MAY 6. 1913, VESTED IN ORIGINAL PATENTEE BY THE PUBLIC LANDS ACT, R.S.O. 1970, CHAP 380, SEC. 63, SUBSEC 1

कृष्ण भाषात्रा माना माना कृष्

ACTON TP. M - 1133



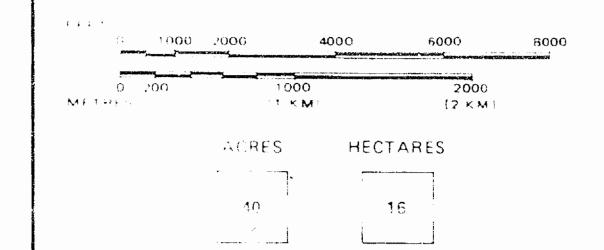
LEGEND

HIGHWAY AND ROUTE No. OTHER ROADS TRAILS SURVEYED LINES TOWNSHIPS BASELINES, ETC. LOTS MINING CLAIMS, PARCELS, ETC. UNSURVEYED LINES CHILINES PARCEL BOUNDARY MINING CLAIMS ETC RAILWAY AND RIGHT OF WAY The state of the state of the state of NON PERENNIAL STREAM FLOODING OR FLOODING RIGHTS SUBDIVISION OR COMPOSITE PLAN RESERVATIONS ORIGINAL SHORELINE MARSH OF MUSKEG MINES TRAVERSE MONUMENT

NOTE

400 Surface Rights Reservation around all lakes and rivers

SCALE 1 INCH = 40 CHAINS



TOWNSHIP OF

MEATH

DISTRICT OF ALGOMA MINING DIVISION

SAULT STE. MARIE



Ministry of Natural Resources

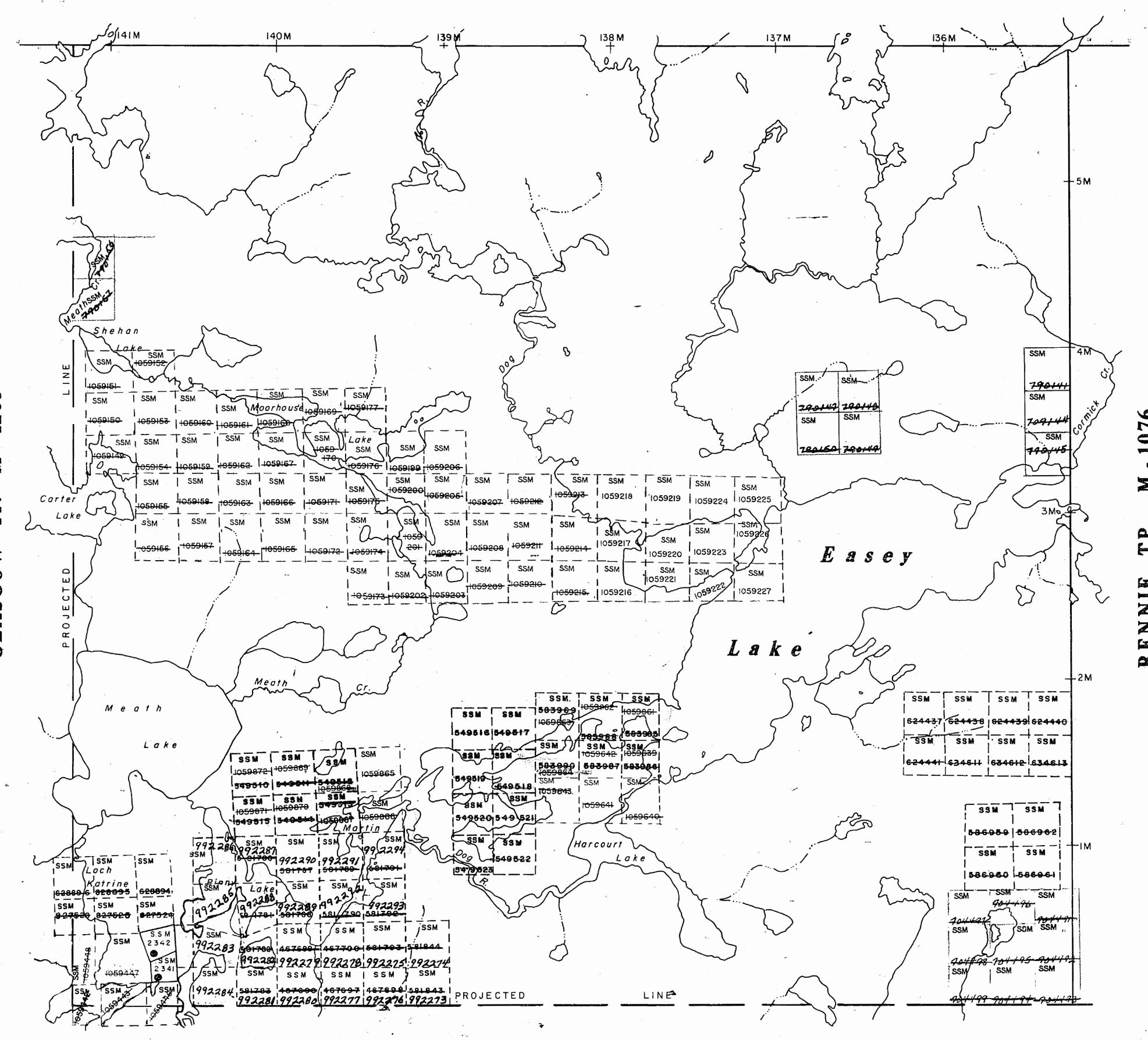
Surveys and Mapping Branch

7 <u>*</u> February 1979

TYPE OF DOCUMENT PATENT, SURFACE & MINING RIGHTS ", SURFACE RIGHTS ONLY ", MINING RIGHTS ONLY LEASE, SURFACE & MINING RIGHTS ", SURFACE RIGHTS ONLY ", MINING RIGHTS ONLY ", MINING RIGHTS ONLY ", MINING RIGHTS ONLY ", MINING RIGHTS ONLY CRESERVATION CANCELLED SAND & GRAVEL NOTE: MINING RIGHTS IN PARCELS PATENTED PRIOR TO MAY 6, 1913, VESTED IN ORIGINAL PATENTEE BY THE PUBLIC

LANDS ACT, R.S.O. 1970, CHAP. 380, SEC. 63, SUBSEC 1

ACTON TP. M - 1133



THE INFORMATION THAT APPEARS ON THIS MAP HAS BEEN COMPILED FROM VARIOUS SOURCES, AND ACCURACY IS NOT GUARANTEED. THOSE WISHING TO STAKE MINING CLAIMS SHOULD CONSULT WITH THE MINING RECORDER, MINISTRY OF NORTHERN DEVELOPMENT AND MINES, FOR ADDITIONAL INFORMATION ON THE STATUS OF THE LANDS SHOWN HEREON.

WEST TP. M-1581

LEGEND

HIGHWAY AND ROUTE No.

OTHER ROADS TRAILS SURVEYED LINES: TOWNSHIPS, BASE LINES, ETC. LOTS, MINING CLAIMS, PARCELS, ETC. UNSURVEYED LINES: LOT LINES PARCEL BOUNDARY MINING CLAIMS ETC. RAILWAY AND RIGHT OF WAY UTILITY LINES NON-PERENNIAL STREAM FLOODING OR FLOODING RIGHTS SUBDIVISION OR COMPOSITE PLAN RESERVATIONS ORIGINAL SHORELINE MARSH OR MUSKEG MINES TRAVERSE MONUMENT NOTE

400' Surface Rights Reservation around all lakes and rivers.

SCALE: 1 INCH = 40 CHAINS

,	0	1000	2000	4	000	6000	
	مسام						×.
METR	0 ES	200		1000 (1 KM)			000 KM)
			ACR	ES .	HEC	TARES	
			40	7		16	

TOWNSHIP OF

MEATH

DISTRICT OF

ALGOMA

MINING DIVISION

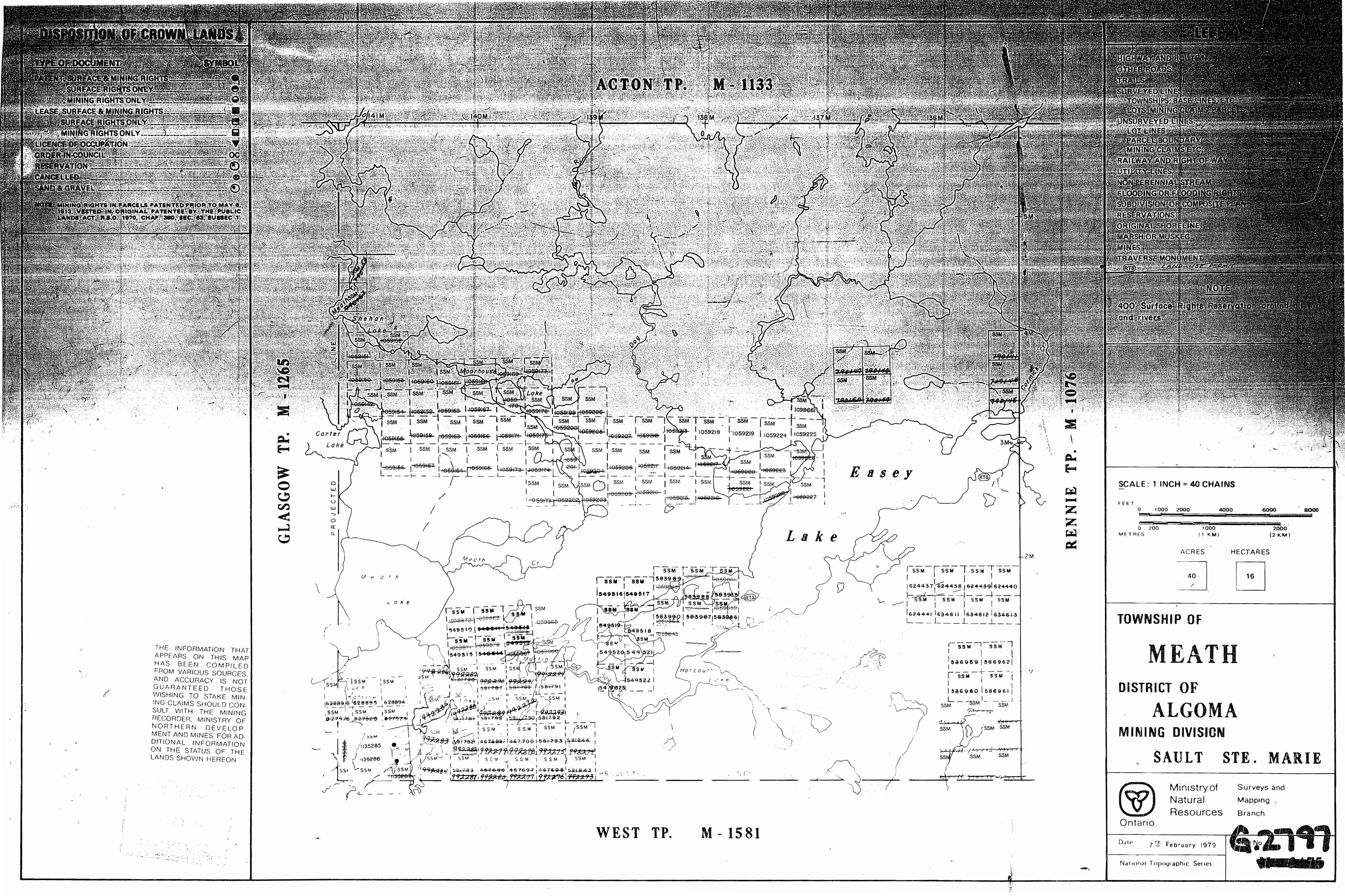
SAULT STE. MARIE



Ministry of Natural Resources

Surveys and Mapping

e 7th February 19**7**9



SYMBOL TYPE OF DOCUMENT PATENT, SURFACE & MINING RIGHTS _____ , SURFACE RIGHTS ONLY_____ \varTheta ", MINING RIGHTS ONLY _____ LEASE, SURFACE & MINING RIGHTS.... , SURFACE RIGHTS ONLY..... 🖽 ", MINING RIGHTS ONLY..... = LICENCE OF OCCUPATION ORDER-IN-COUNCIL RESERVATION _____ CANCELLED _____ SAND & GRAVEL

NOTE: MINING RIGHTS IN PARCELS PATENTED PRIOR TO MAY 6,

1913, VESTED IN ORIGINAL PATENTEE BY THE PUBLIC LANDS ACT, R.S.O. 1970, CHAP. 380, SEC. 63, SUBSEC 1.

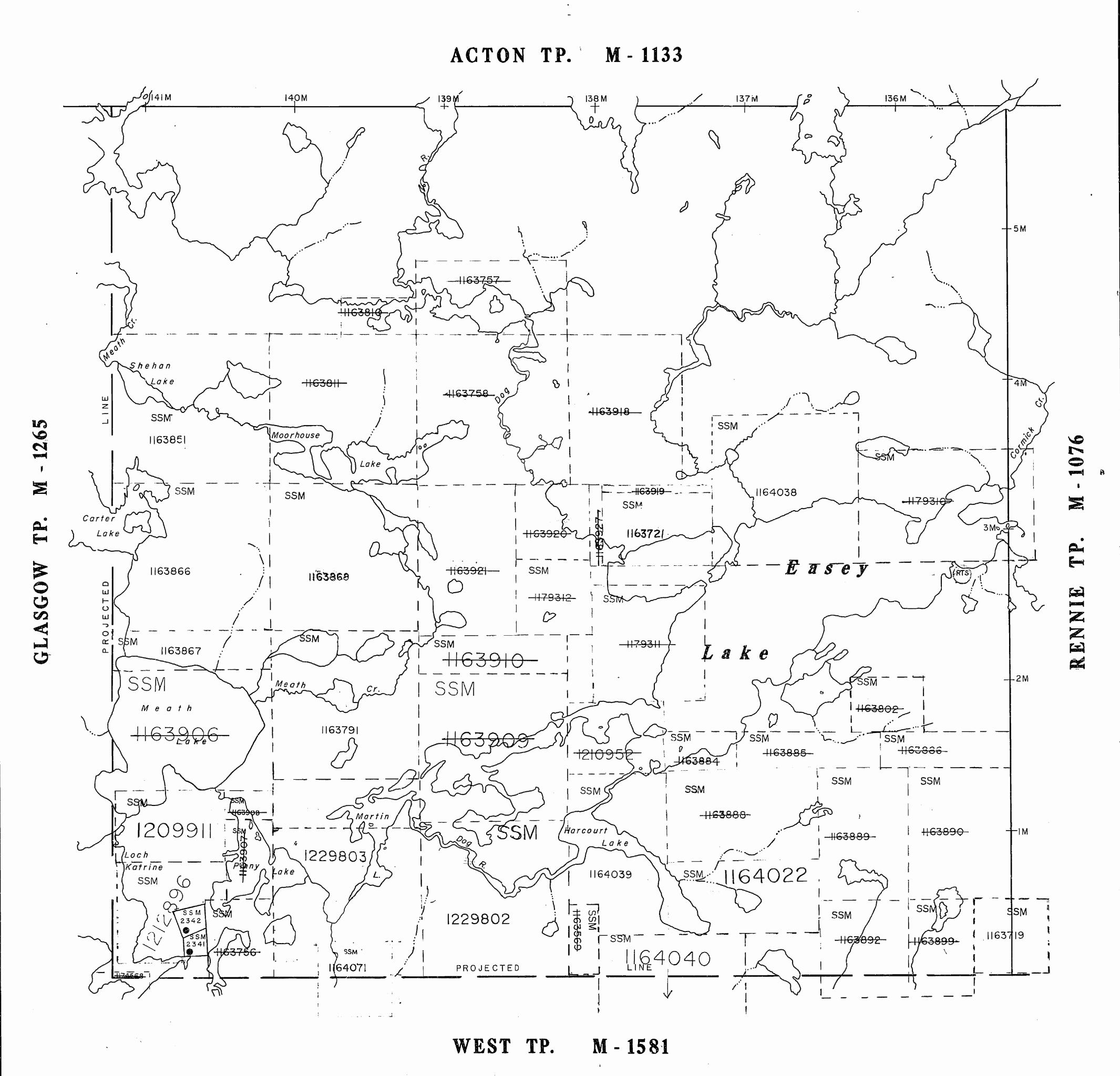
DISPOSITION OF CROWN LANDS

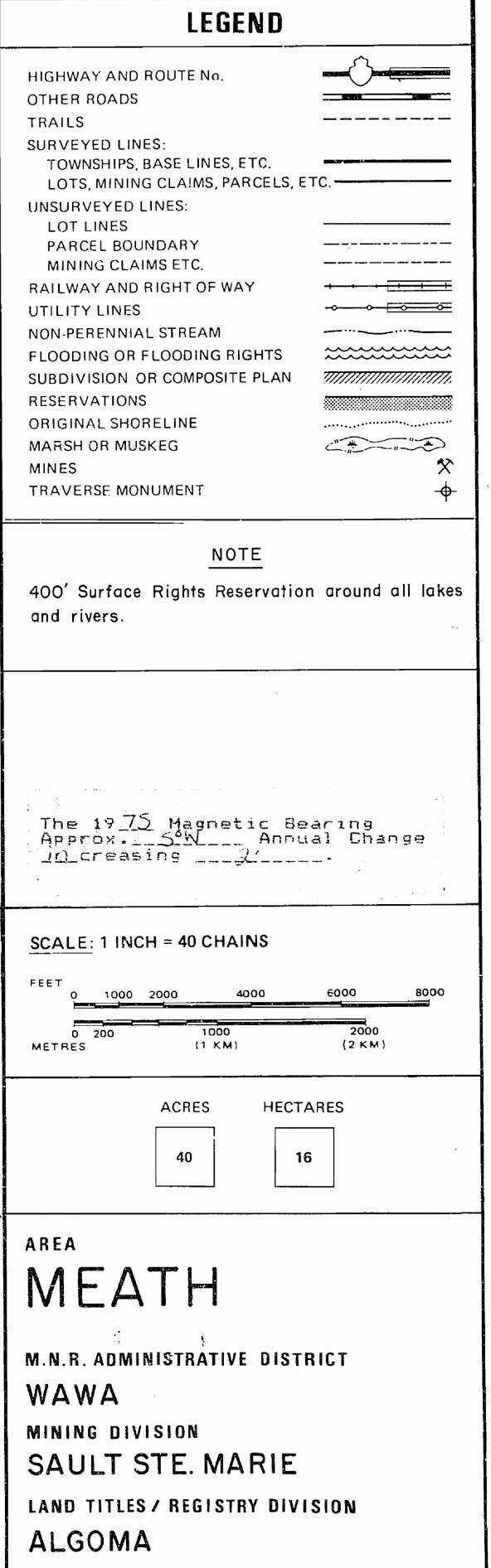
DATE OF ISSUE

MAR 2 3 1998

PROVINCIAL RECORDING OFFICE - SUDBURY

THE INFORMATION THAT APPEARS ON THIS MAP HAS BEEN COMPILED FROM VARIOUS SOURCES, AND ACCURACY IS NOT GUARANTEED. THOSE WISHING TO STAKE MIN-ING CLAIMS SHOULD CON-SULT WITH THE MINING RECORDER, MINISTRY OF NORTHERN DEVELOP-MENT AND MINES, FOR AD-DITIONAL INFORMATION ON THE STATUS OF THE LANDS SHOWN HEREON.





Ministry of

and Mines

Number

Northern Development

Ministry of

Resources

Naturai

Date APRIL 29,1992.

Ontario

7.8,9.10.11.12,1.2,3,4.5,6

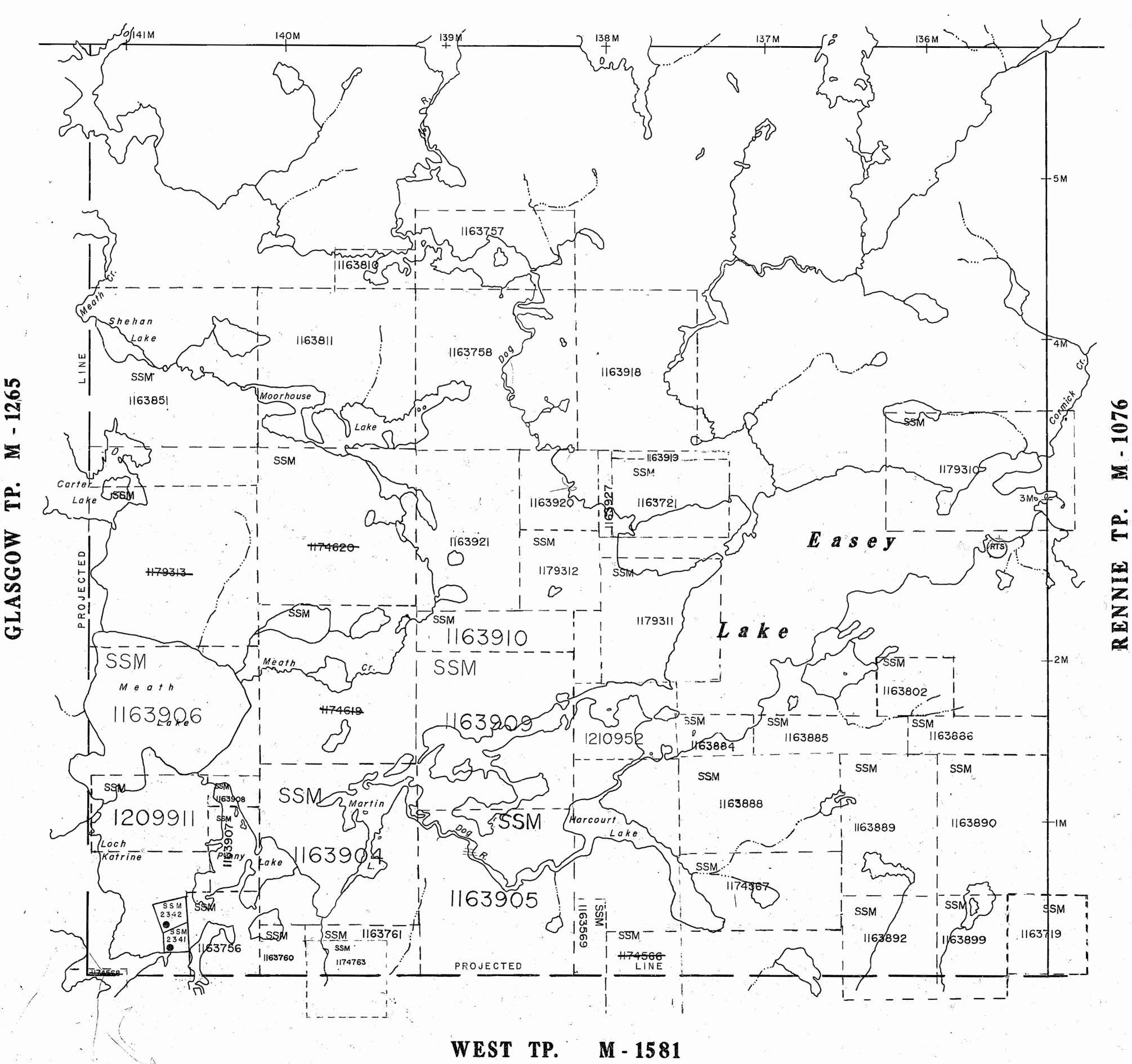
ME WAS DOWN

RECEIPED

DISPOSITION OF CROWN LANDS

TYPE OF DOCUMENT	SYMBOL
PATENT, SURFACE & MINING RIGHTS	
", SURFACE RIGHTS ONLY	
", MINING RIGHTS ONLY	O
LEASE, SURFACE & MINING RIGHTS	
", SURFACE RIGHTS ONLY	
" , MINING RIGHTS ONLY	
LICENCE OF OCCUPATION	A
ORDER-IN-COUNCIL	OC
RESERVATION	R
CANCELLED	⊗
SAND & GRAVEL	
NOTE: MINING RIGHTS IN PARCELS PATENTED PRICE 1913, VESTED IN ORIGINAL PATENTEE BY LANDS ACT, R.S.O. 1970, CHAP. 380, SEC. 6	THE PUBLIC

ACTON TP. M - 1133



NOTE

LEGEND

HIGHWAY AND ROUTE No.

TOWNSHIPS, BASE LINES, ETC.

LOTS, MINING CLAIMS, PARCELS, ETC.

OTHER ROADS

SURVEYED LINES:

UNSURVEYED LINES:

PARCEL BOUNDARY MINING CLAIMS ETC.

NON-PERENNIAL STREAM

RAILWAY AND RIGHT OF WAY

FLOODING OR FLOODING RIGHTS

SUBDIVISION OR COMPOSITE PLAN

LOT LINES

UTILITY LINES

RESERVATIONS

MINES

ORIGINAL SHORELINE

TRAVERSE MONUMENT

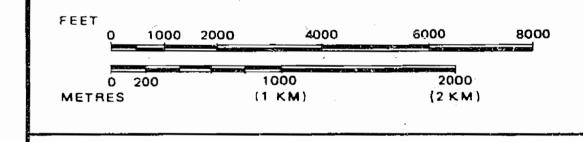
MARSH OR MUSKEG

TRAILS

400' Surface Rights Reservation around all lakes and rivers.

The 1975 Magnetic Bearing Approx. 50 Magnetic Bearing Micreasing ______.

SCALE: 1 INCH = 40 CHAINS



ACRES

HECTARES

40

16

AREA

MEATH

M.N.R. ADMINISTRATIVE DISTRICT

WAWA

MINING DIVISION

SAULT STE. MARIE

LAND TITLES / REGISTRY DIVISION ALGOMA



Ministry of Natural Resources

Ministry of Northern Development and Mines

Date APRIL 29,1992

Number G-2797

HAS BEEN COMPILED FROM VARIOUS SOURCES, AND ACCURACY IS NOT GUARANTEED. THOSE WISHING TO STAKE MINING CLAIMS SHOULD CONSULT WITH THE MINING SELT STE NATE MINHS DIVERZA RECEIVED RECORDER, MINISTRY OF NORTHERN DEVELOP-7,8,9,10,11,121,2,3,4,5,6 MENT AND MINES, FOR ADDITIONAL INFORMATION ON THE STATUS OF THE

THE INFORMATION THAT

APPEARS ON THIS MAP

LANDS SHOWN HEREON.

DISPOSITION OF CROWN LANDS

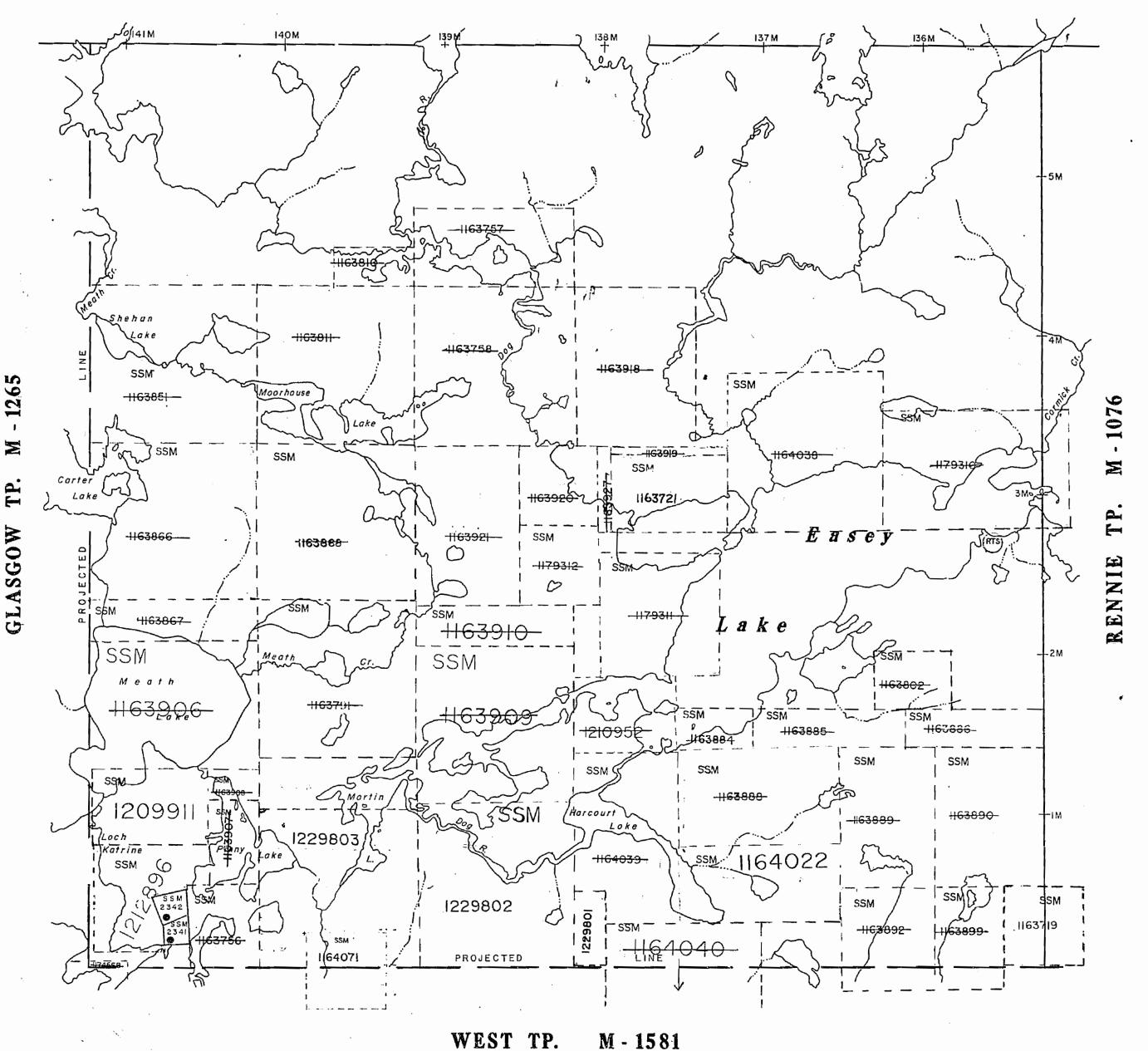
TYPE OF DOCUMENT SYN	MBOL
PATENT, SURFACE & MINING RIGHTS ", SURFACE RIGHTS ONLY ", MINING RIGHTS ONLY	\varTheta
LEASE, SURFACE & MINING RIGHTS	M
", MINING RIGHTS ONLYLICENCE OF OCCUPATIONORDER-IN-COUNCIL	 ▼
RESERVATIONCANCELLED SAND & GRAVEL	®

NOTE: MINING RIGHTS IN PARCELS PATENTED PRIOR TO MAY 6, 1913, VESTED IN ORIGINAL PATENTEE BY THE PUBLIC LANDS ACT, R.S.O. 1970, CHAP. 380, SEC. 63, SUBSEC 1.

LARISTE MANEAUNIS DIVERNI RECEIVED

AUG 1 8 1992 AM PM 7.8.9.10.11.12.1.2.3.4.5.6 THE INFORMATION THAT APPEARS ON THIS MAP HAS BEEN COMPILED FROM VARIOUS SOURCES, AND ACCURACY IS NOT GUARANTEED. THOSE WISHING TO STAKE MINING CLAIMS SHOULD CONSULT WITH THE MINING RECORDER, MINISTRY OF NORTHERN DEVELOPMENT AND MINES, FOR ADDITIONAL INFORMATION ON THE STATUS OF THE LANDS SHOWN HEREON.

ACTON TP. M - 1133



LEGEND HIGHWAY AND ROUTE No. OTHER ROADS TRAILS SURVEYED LINES: TOWNSHIPS, BASE LINES, ETC LOTS, MINING CLAIMS, PARCELS, ETC. UNSURVEYED LINES: LOT LINES PARCEL BOUNDARY MINING CLAIMS ETC. RAILWAY AND RIGHT OF WAY **UTILITY LINES** NON PERENNIAL STREAM FLOODING OR FLOODING RIGHTS SUBDIVISION OR COMPOSITE PLAN RESERVATIONS **ORIGINAL SHORELINE** MARSH OR MUSKEG MINES TRAVERSE MONUMENT NOTE 400' Surface Rights Reservation around all lakes and rivers. The 1975 Hagnetic Bearing Approx. Sew Annual Change SCALE: 1 INCH = 40 CHAINS 1000 2000 (2 KM) METRES

ACRES HECTARES

40

16

MEATH

M.N.R. ADMINISTRATIVE DATE OF ISSUE

MINING DIVISION

JUN 0 5 1998

SAULT STE. MARNING OFFICE - SUDBURY LAND TITLES / REGISTRY DIVISION

ALGOMA



Ministry of Natural Resources Ministry of Northern Development and Mines

Number

ario

Date APRIL 29,1992

G-2797

DISPOSITION OF CROWN LANDS

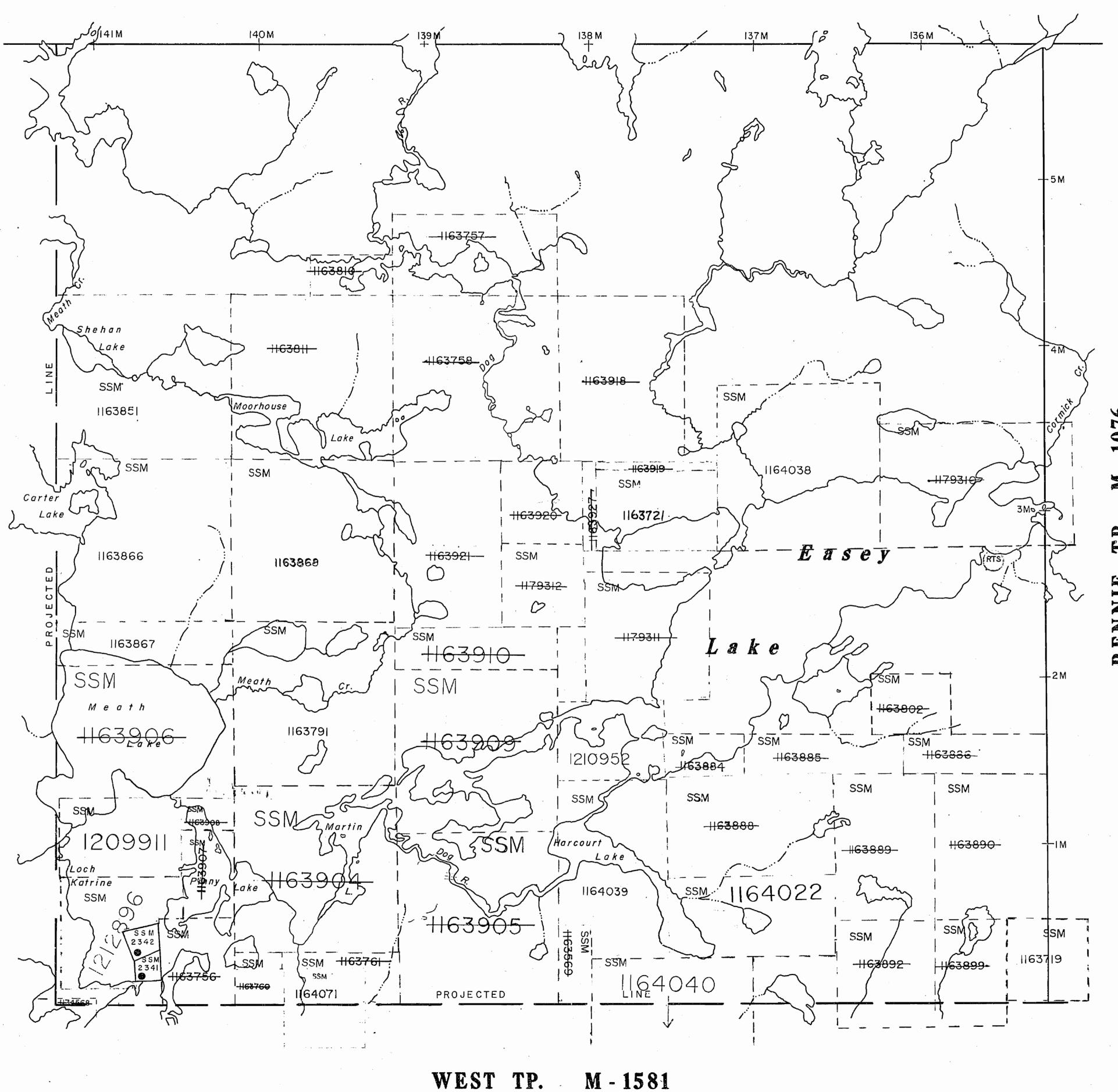
SYMBOL TYPE OF DOCUMENT PATENT, SURFACE & MINING RIGHTS _____ , SURFACE RIGHTS ONLY____ , MINING RIGHTS ONLY _____ LEASE, SURFACE & MINING RIGHTS " , SURFACE RIGHTS ONLY..... ", MINING RIGHTS ONLY..... LICENCE OF OCCUPATION ______ ORDER-IN-COUNCIL RESERVATION _____ CANCELLED _____ SAND & GRAVEL _____

NOTE: MINING RIGHTS IN PARCELS PATENTED PRIOR TO MAY 6,

1913, VESTED IN ORIGINAL PATENTEE BY THE PUBLIC

LANDS ACT, R.S.O. 1970, CHAP. 380, SEC. 63, SUBSEC 1.

ACTON TP. M - 1133



以其能夠的。 如**的** REALUED

7, 8, 9, 1011, 12, 1, 2, 3, 4, 5, 8

APPEARS ON THIS MAP HAS BEEN COMPILED FROM VARIOUS SOURCES, AND ACCURACY IS NOT GUARANTEED. THOSE WISHING TO STAKE MIN-ING CLAIMS SHOULD CON-SULT WITH THE MINING RECORDER, MINISTRY OF NORTHERN DEVELOP-MENT AND MINES, FOR AD-DITIONAL INFORMATION ON THE STATUS OF THE LANDS SHOWN HEREON.

THE INFORMATION THAT

42

0

LEGEND

HIGHWAY AND ROUTE No. OTHER ROADS TRAILS ___________ SURVEYED LINES: TOWNSHIPS, BASE LINES, ETC. LOTS, MINING CLAIMS, PARCELS, ETC. — UNSURVEYED LINES: LOT LINES PARCEL BOUNDARY MINING CLAIMS ETC. RAILWAY AND RIGHT OF WAY UTILITY LINES NON-PERENNIAL STREAM FLOODING OR FLOODING RIGHTS SUBDIVISION OR COMPOSITE PLAN RESERVATIONS

NOTE

400' Surface Rights Reservation around all lakes and rivers.

The 1975 Magnetic Bearing Approx.__5W___ Annual Change

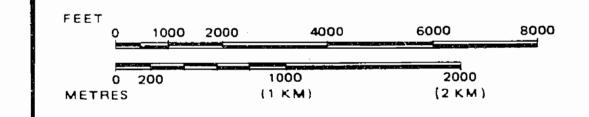
SCALE: 1 INCH = 40 CHAINS

ORIGINAL SHORELINE

TRAVERSE MONUMENT

MARSH OR MUSKEG

MINES



ACRES HECTARES

16 40

DATE OF ISSUE

AREA MEAT

FEB 2 0 1998

PROVINCIAL RECORDING OFFICE - SUDBURY

M.N.R. ADMINISTRATIVE DISTRICT

AWAW

MINING DIVISION SAULT STE. MARIE

LAND TITLES / REGISTRY DIVISION

ALGOMA



Ministry of Natural Resources Ministry of Northern Development and Mines

Date APRIL 29,1992.

Number

TYPE OF DOCUMENT PATENT, SURFACE & MINING RIGHTS ", SURFACE RIGHTS ONLY ", MINING RIGHTS ONLY LEASE, SURFACE & MINING RIGHTS

", SURFACE RIGHTS ONLY__

", MINING RIGHTS ONLY.....

LICENCE OF OCCUPATION _____

ORDER-IN-COUNCIL

CANCELLED

RESERVATION _____

SAND & GRAVEL

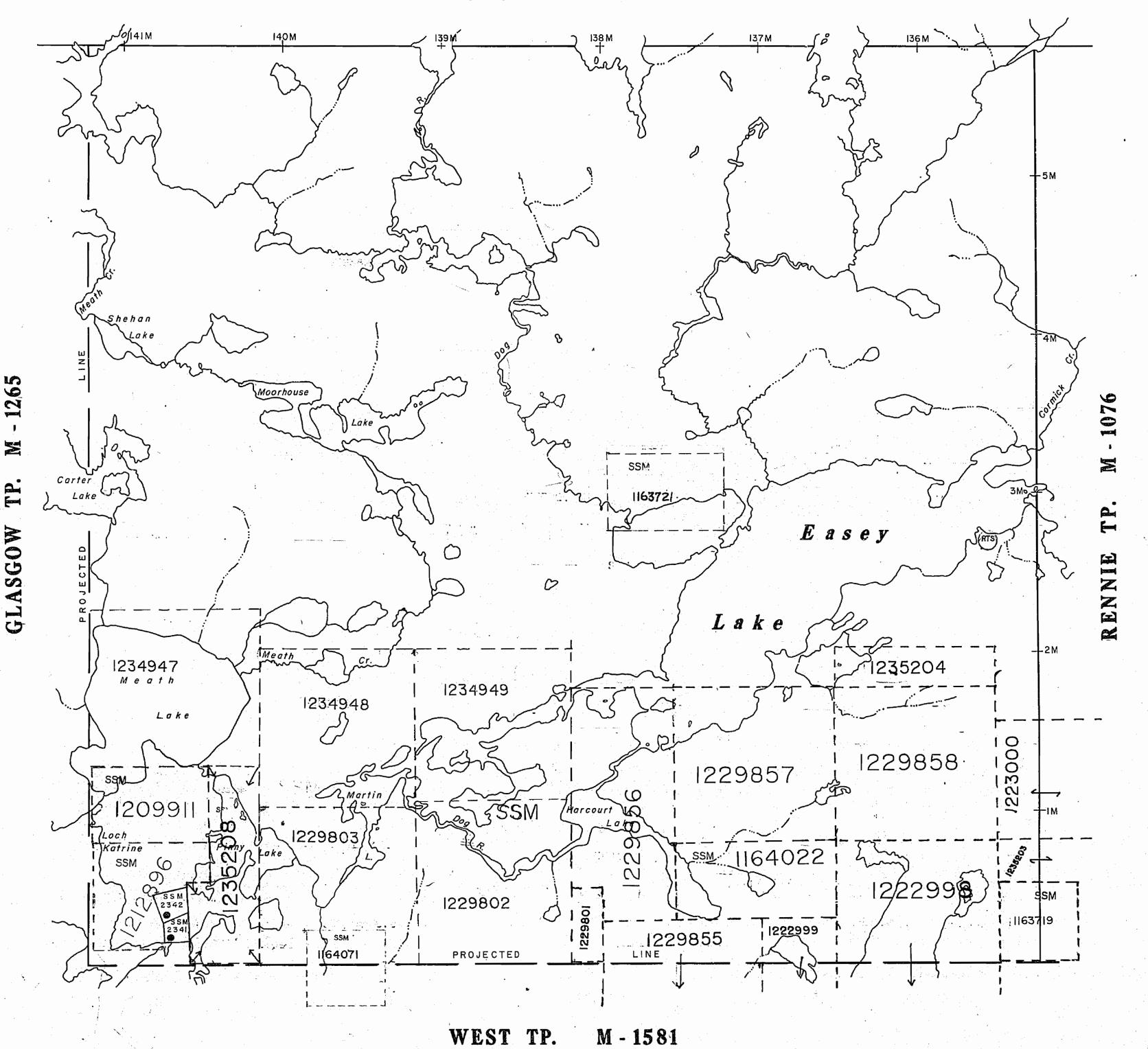
NOTE: MINING RIGHTS IN PARCELS PATENTED PRIOR TO MAY 6, 1913, VESTED IN ORIGINAL PATENTEE BY THE PUBLIC LANDS ACT, R.S.O. 1970, CHAP. 380, SEC. 63, SUBSEC 1.

FROM AND GUA WISH ING (

AM AUG 1 8 1992 PM 7.8.9,10,11,12,1.2.3.4.5.6

THE INFORMATION THAT APPEARS ON THIS MAP HAS BEEN COMPILED FROM VARIOUS SOURCES, AND ACCURACY IS NOT GUARANTEED. THOSE WISHING TO STAKE MINING CLAIMS SHOULD CONSULT WITH THE MINING RECORDER, MINISTRY OF NORTHERN DEVELOPMENT AND MINES, FOR ADDITIONAL INFORMATION ON THE STATUS OF THE LANDS SHOWN HEREON.

ACTON TP. \ M - 1133



LEGEND

HIGHWAY AND ROUTE No. OTHER ROADS TRAILS SURVEYED LINES: TOWNSHIPS, BASE LINES, ETC. LOTS, MINING CLAIMS, PARCELS, ETC **UNSURVEYED LINES:** LOT LINES PARCEL BOUNDARY MINING CLAIMS ETC. RAILWAY AND RIGHT OF WAY UTILITY LINES NON-PERENNIAL STREAM FLOODING OR FLOODING RIGHTS SUBDIVISION OR COMPOSITE PLAN RESERVATIONS ORIGINAL SHORELINE MARSH OR MUSKEG MINES TRAVERSE MONUMENT

NOTE

400' Surface Rights Reservation around all lakes and rivers.

The 1975 Magnetic Bearing Approx. 5 W ___ Annual Change Increasing ___ 2'___.

SCALE: 1 INCH = 40 CHAINS

FEET 0	1000	2000	4000	6000	80
0 METRES	200		1000 (1 KM)	2000 (2 KM)	

ACRES HECTARES

40

16

MEATH

M.N.R. ADMINISTRATIVE DISTRICT

WAWA

MINING DIVISION

SAULT STE. MARIE

LAND TITLES / REGISTRY DIVISION

ALGOMA



Ministry of Natural Resources Ministry of Northern Development and Mines

Date APRIL 29,1992

Number G-2797

DISPOSITION OF CROWN LANDS TYPE OF DOCUMENT SYMBOL PATENT, SURFACE & MINING RIGHTS _____ **ACTON TP.** M - 1133 , SURFACE RIGHTS ONLY..... , MINING RIGHTS ONLY _____ LEASE, SURFACE & MINING RIGHTS , SURFACE RIGHTS ONLY..... " , MINING RIGHTS ONLY..... LICENCE OF OCCUPATION ORDER-IN-COUNCIL RESERVATION ______ ® CANCELLED -------SAND & GRAVEL NOTE: MINING RIGHTS IN PARCELS PATENTED PRIOR TO MAY 6, 1913, VESTED IN ORIGINAL PATENTEE BY THE PUBLIC LANDS ACT, R.S.O. 1970, CHAP. 380, SEC. 63, SUBSEC 1. SSM 79014 790147 19014 790150 790149 E asey GLASG RENNI Lake Meath MeathLake THE INFORMATION THAT APPEARS ON THIS MAP 1194335 1194334 1194336 APPEARS ON THIS MAP HAS BEEN COMPILED FROM VARIOUS SOURCES, AND ACCURACY IS NOT GUARANTEED. THOSE WISHING TO STAKE MINING CLAIMS SHOULD CONSULT WITH THE MINING RECORDER, MINISTRY OF NORTHERN DEVELOPMENT AND MINES, FOR ADDITIONAL INFORMATION ON THE STATUS OF THE LANDS SHOWN HEREON. 1140767 Harcourt V Hotrina /ROJECTED M - 1581 WEST TP.

LEGEND HIGHWAY AND ROUTE No. OTHER ROADS TRAILS SURVEYED LINES: TOWNSHIPS, BASE LINES, ETC. LOTS, MINING CLAIMS, PARCELS, ETC. UNSURVEYED LINES: LOT LINES PARCEL BOUNDARY MINING CLAIMS ETC. RAILWAY AND RIGHT OF WAY UTILITY LINES, NON-PERENNIAL STREAM FLOODING OR FLOODING RIGHTS SUBDIVISION OR COMPOSITE PLAN RESERVATIONS ORIGINAL SHORELINE MARSH OR MUSKEG MINES TRAVERSE MONUMENT LAND USE PERMIT NOTE 400' Surface Rights Reservation around all lakes and rivers. SCALE: 1 INCH = 40 CHAINS METRES (1 KM) (2 KM) TOWNSHIP OF MEATH DISTRICT OF **ALGOMA** MINING DIVISION STE. MARIE Ministry of Surveys and Natural Resources Branch Ontario Date 7th February 1979