

ORDER

SECTION 35, THE MINING ACT, R.S.O. 1990

ORDER NO. O-TB-02/17

The MINING RIGHTS of the areas outlined in red on the attached sketch, in multiple townships, in the Thunder Bay Mining Division, containing 145.1 hectares, more or less, are hereby REOPENED to prospecting, staking out, sale or lease.

These areas were originally withdrawn by Orders W-TB 21/11, W-TB 30/12, W-TB 31/12 and W-TB 32/12, to allow the Ministry of Transportation to secure aggregate resources for future road construction.

This order comes into effect upon signing.

Date: JAN 12 2017

Time: 10:45 a.m.

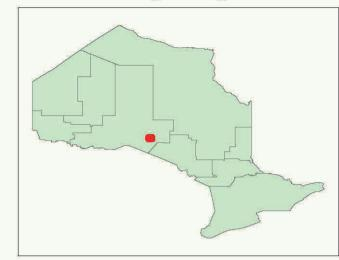
ORIGINAL SIGNED BY TONY SCARR

Tony Scarr, Provincial Mining Recorder Mining Lands Section Mines and Minerals Division

Copies: Senior Manager, Mining Lands Section, MNDM, Sudbury Provincial Mining Recorder, MNDM, Sudbury Provincial Lands Specialist - CLR



O-TB-02/17 Walsh Township (G-0636) **Thunder Bay Mining District**



Mining Lands Features

Freehold Patent, S+M

Freehold Patent, SRO

Freehold Patent, MRO

Leasehold Patent, S+M

Leasehold Patent, SRO

Leasehold Patent, MRO

Licence of Occupation, S+M

Licence of Occupation, SRO

Licence of Occupation, MRO

Tower

Dispositions Symbols

0

0

Base Features W-TB-32/12 + Tower



Camp ? Unknown OIC Order in Council LUP Land Use Permit WPLA WPLA **MNDM** Alienations Active, Withdrawal Active, Notice Cancelled, Withdrawal Cancelled, Notice **MNDM Mining Claims** Active Cancelled Pending **MNDM Dispositions** Active Cancelled Kilometers

This map should not be relied on as a precise indicator of routes or locations, nor as a guide to navigation. The Ontario Ministry of Natural Resources (OMNR) shall not be liable in any way for the use of, or reliance upon, this map or any information on this map. Il ne faut pas présumer que cette carte indique précisément les

1:51,816

05

voies et les lieux, ni s'en servir comme guide à la navigation. Le ministère des Richesses naturelles de l'Ontario (MRN) n'assume aucune responsabilité quelle qu'elle soit relativement à l'utilisation de cette carte ou de la confiance qui serait mise en celle-ci.

© Queen's Printer for Ontario,

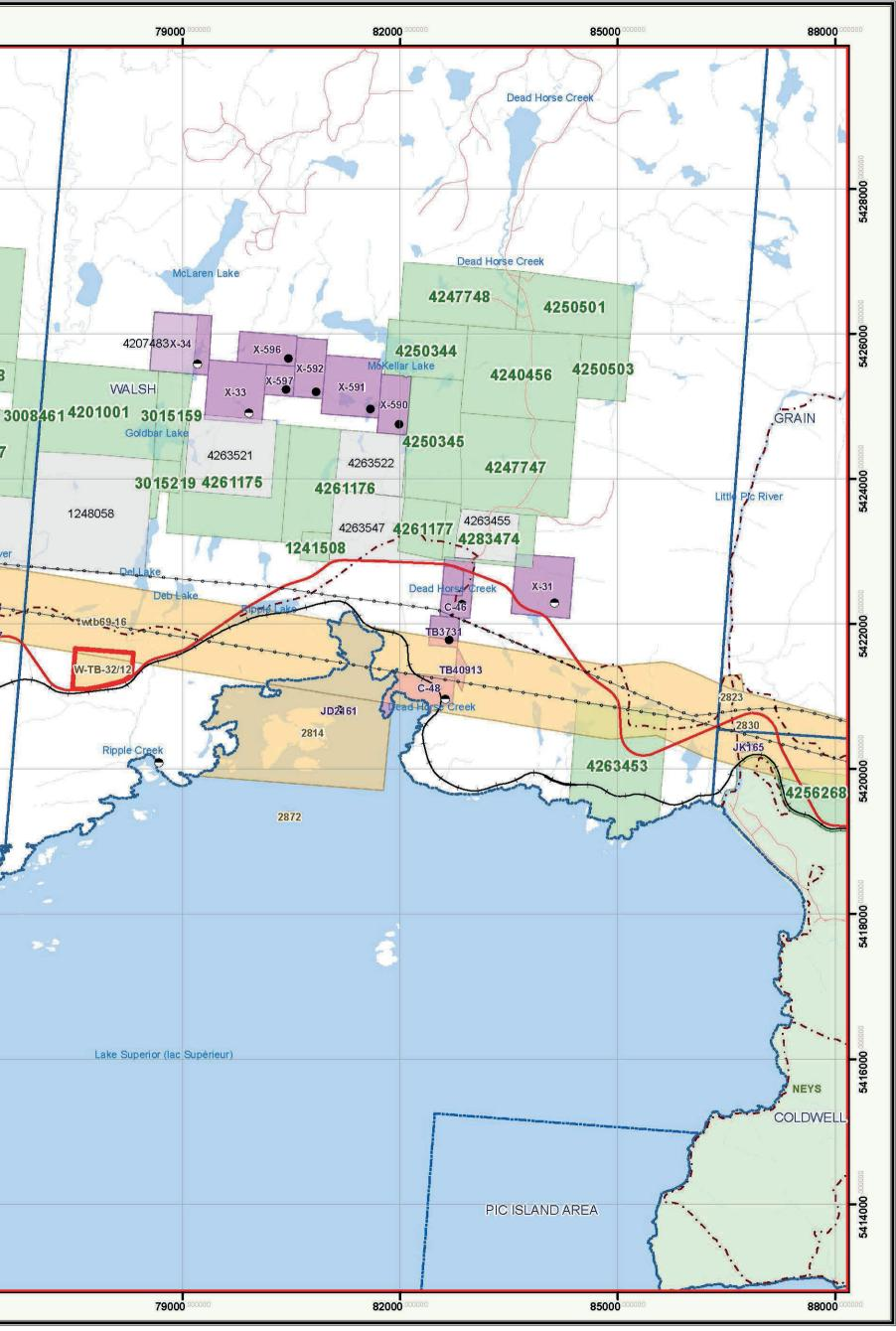
N-LL-C2217 4247134 4247133 4240826 4204511 4240816 4204512 4247136 Bonne Lake Prospect South Lake 1233238 1233239 3012213 4246412 3003591 3012210 3012208 Spider Lake 4272605 3008224 4228962; 3012207 3012209 TUURI REG.PLAN M-344 REG.PLAN M-344 3000966 4272603 -----4274542 W-TB-65/05 3008460 4277408 3015123 Prairie Riv 4277409 Steel River 4277407 Grassy Lake. 4258078 1234814 4276840 TB<u>1</u>928----542200 TB1927 4228963 4240821 1234815 3015093 Licence of Occupation, not specified 4208436 Black Fox Lake 3015094 -3014934 420750 PRAIRIE RIVER MOUTH EG. PLAN M - 133 4240819 Little Steel La Sandy Lake Angel Lake WP2008-250 Z. 541600 W-TB-23/06 ake Superior National Marine Conservation Area 541400 <May 12, 2016> 73000 76000

73000

76000

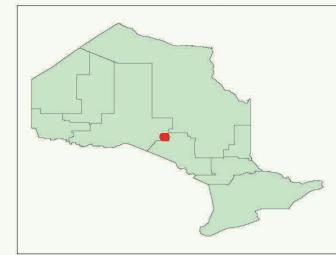
70000

70000









Freehold Patent, S+M

Freehold Patent, SRO

Freehold Patent, MRO

Leasehold Patent, S+M

Leasehold Patent, SRO

Leasehold Patent, MRO

0

0

Tower

Camp

Unknown

OIC Order in Council

LUP Land Use Permit

Active, Withdrawal

Cancelled, Withdrawal

Cancelled, Notice

Active, Notice

Active

Cancelled

Active

Kilometers

Ν

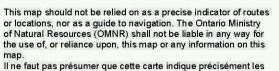
Cancelled

WPLA WPLA

?

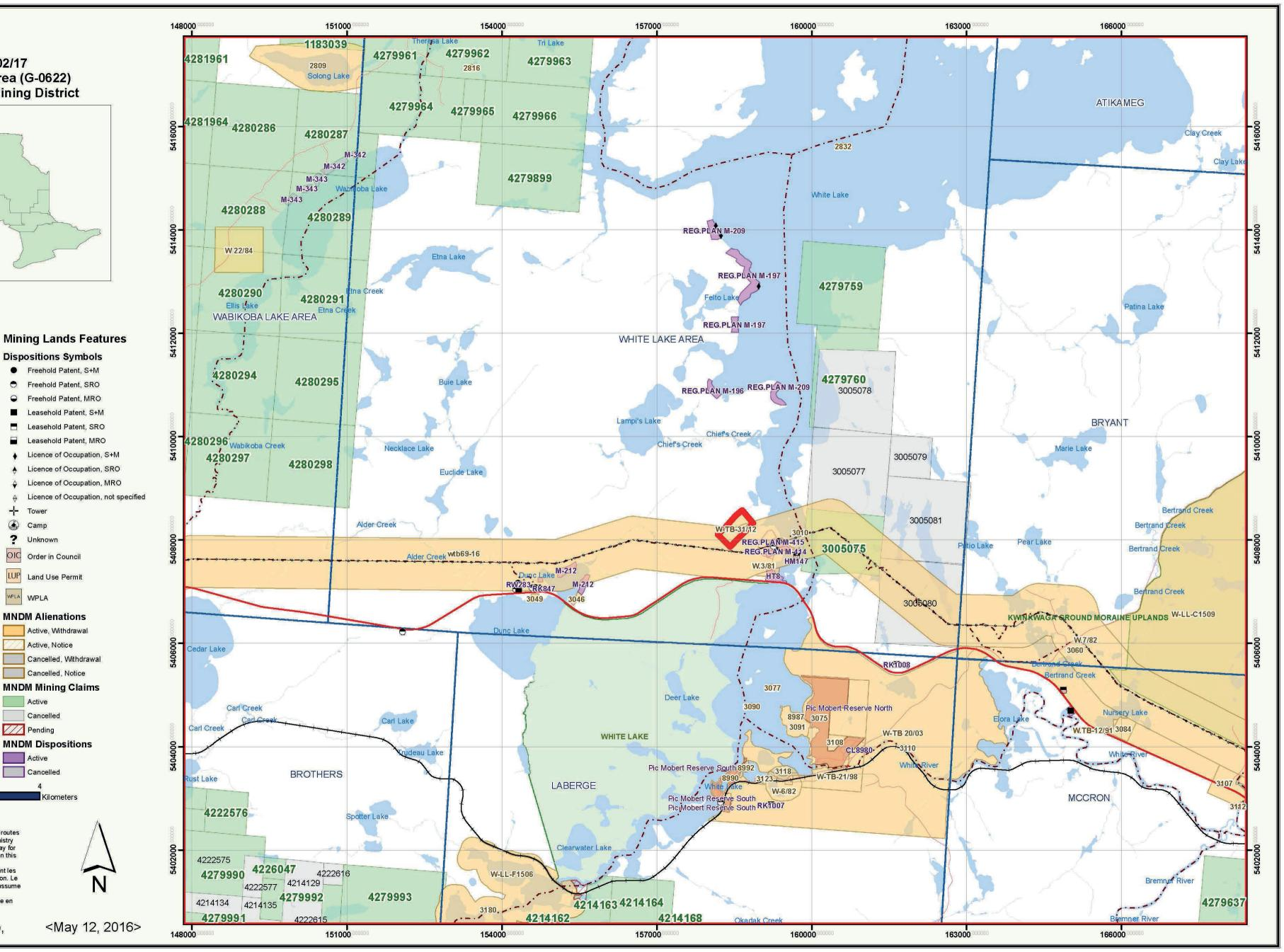


1:51,816 05



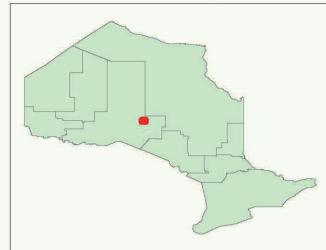
voies et les lieux, ni s'en servir comme guide à la navigation. Le ministère des Richesses naturelles de l'Ontario (MRN) n'assume aucune responsabilité quelle qu'elle soit relativement à l'utilisation de cette carte ou de la confiance qui serait mise en celle-ci.

© Queen's Printer for Ontario,





O-TB-02/17 AbreyTownship (G-00321) Thunder Bay Mining District





or locations, nor as a guide to navigation. The Ontario Ministry of Natural Resources (OMNR) shall not be liable in any way for the use of, or reliance upon, this map or any information on this map. Il ne faut pas présumer que cette carte indique précisément les

voies et les lieux, ni s'en servir comme guide à la navigation. Le ministère des Richesses naturelles de l'Ontario (MRN) n'assume aucune responsabilité quelle qu'elle soit relativement à l'utilisation de cette carte ou de la confiance qui serait mise en celle-ci.

© Queen's Printer for Ontario,

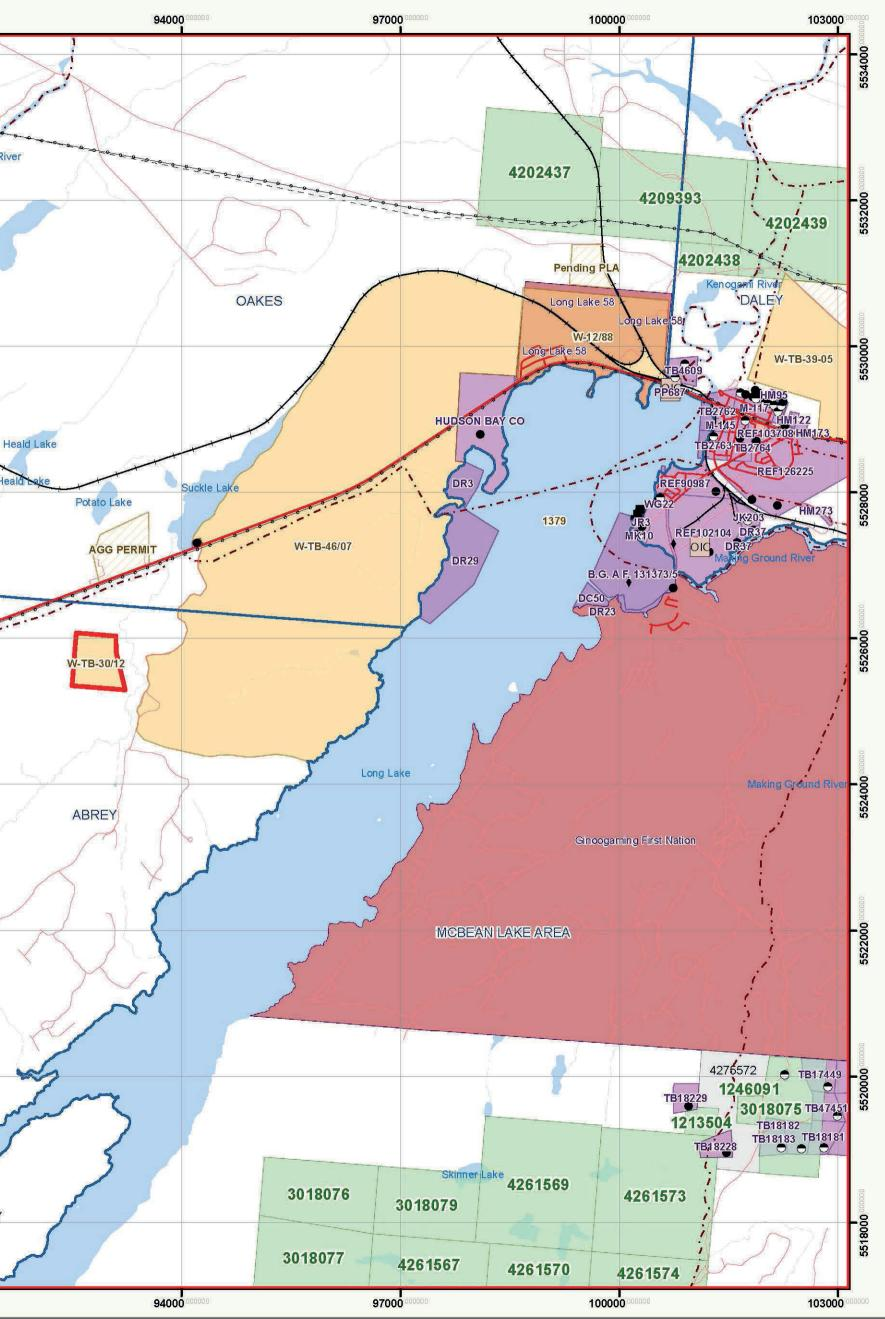
<May 12, 2016>

85000 91000 88000 . Kenogan is River CL351 P.PL 4278901 Crib HOUCK Octopus L BALASTPIT C W-TB-49/11 552(enogamisis Lake REG.PLAN[®]M-160 REG.PLAN[®]-181 Yak Lake W-33/83 Cray Lake CROLL eral Lake ABREY 551800 TB10777 TB10774 TB10942 TB10775 TB10941 TB10776 TB10773 TB10778 COLTHAM

88000

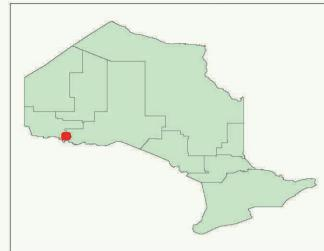
91000

85000





O-TB-02/17 Factor Lake Area (G-0527) **Thunder Bay Mining District**



Dispositions Symbols

Freehold Patent, S+M

0

0

?

Tower

Camp

Unknown

OIC Order in Council

LUP Land Use Permit

MNDM Alienations

Active, Notice

Active, Withdrawal

Cancelled, Notice

Cancelled

MNDM Dispositions

Kilometers

Active

Cancelled

MNDM Mining Claims

Cancelled, Withdrawal

WPLA WPLA

Active

Pending

Freehold Patent, SRO

Freehold Patent, MRO

Leasehold Patent, S+M

Base Features W-TB-20/11 + Tower △ Work Camp Utility Site MNDM Administrative Boundaries



1:51,816 0.5

This map should not be relied on as a precise indicator of routes or locations, nor as a guide to navigation. The Ontario Ministry of Natural Resources (OMNR) shall not be liable in any way for the use of, or reliance upon, this map or any information on this map. Il ne faut pas présumer que cette carte indique précisément les

voies et les lieux, ni s'en servir comme guide à la navigation. Le ministère des Richesses naturelles de l'Ontario (MRN) n'assume aucune responsabilité quelle qu'elle soit relativement à l'utilisation de cette carte ou de la confiance qui serait mise en celle-ci.

© Queen's Printer for Ontario,

