

ORDER

SECTION 35, THE MINING ACT, R.S.O. 1990

ORDER NO. W-L-11/19

The MINING RIGHTS of the area outlined in red on the attached sketch, situated within cells 31M05G020, 31M05G040, 31M05G060 and 31M05J400, in the Townships of Lorrain (G-3438) and Bucke (G-3413), Larder Lake Mining Division, containing 88 hectares more or less, are hereby WITHDRAWN from prospecting, mining claim registration, sale or lease.

This area is WITHDRAWN while the Ministry determines the status of the lands, Sec.29(1)(a).

Saving, excepting and reserving hereto and herefrom, all other lands patented, sold, leased or otherwise alienated by the Crown at the date of this Order.

Any alienated lands lying within the limits of these withdrawn areas that revert to the Crown subsequent to the date of this Order will automatically be considered to be withdrawn as part of this Order.

This order comes into effect upon signing.

"Original Signed by Scott Cousineau"

Date: February 19, 2019

Scott Cousineau, Provincial Mining Recorder

Mining Lands Section

Time: 2:55:01 pm E.S.T. Mines and Minerals Division

Copies:

Senior Manager, Mining Lands Section, ENDM, Sudbury Provincial Mining Recorder, ENDM, Sudbury Provincial Lands Specialist – CLR

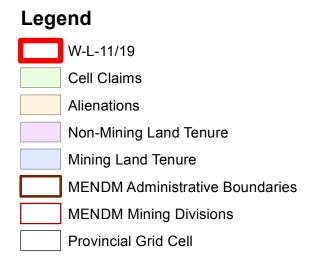
MINISTRY OF ENERGY, NORTHERN DEVELOPMENT AND MINES

MLAS Map Viewer

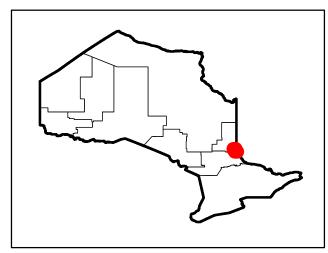
Order No. W-L-11/19


Notes:
Cell 31M05G020, 31M05G040,
31M05G060 & 31M05J400
Townships of Lorrain & Bucke
Larder Lake Mining Division

31M05J357	31M05J358	31M05J359 182901	31M05J360 PAT-19184313045	31M05l341 136936	31M05l342 311758	31M05l343 110614	31M05l344
N29 REG PLAN M-6 T4203042031 31M05J377 530966		5	129 ³ REG PLAN M 31M05J380		N29 105542 31M05l362	293861 31M05l363	CL2671 31M05I364
1// 3//	DEC DI	AN M 127 N29	N291	1537			
31M05J397 REG-PLAN M-75 N29	138046 31M05J398		1 31M05J400	144461 31M05l381T30	Wm 514 31M05l382 322498	PAT-4381 239368 31M05l383	31M05I384
31M05G017 PAT-19731	306602 31M05G018	138047 31M05G019 PAT-20091	29 31M05G020	540699 31M05H001	540732 31M05H002 PAT-204	PAT-43815 540733 31M05H003	PAT-43813 31M05H004 299746 696
* 31M05G037 PAT-19732	256716 31M05G038 PAT-19733	294505 31M05G039 L342414	541402 31M05G040	122198 31M05H021	PAT-204 199824 31M05H022 PAT-490	31 31M05H023	31M05H024 933
300 m							
257840 31M05G057 PAT-52355	209106 31M05G058 S471661 F	196473 31M05G059 PAT-19485PAT-194	Wm 31M05G060 88	540741 31M05H041 Vm	540700 31M05H042 PAT-49	31M05H043 019 REF10367	275705 127176 31M05H044
110911 31M05G077 144172 \$47290	143707 PAT-19487 31M05G078 6 201795 PAT-19490 31M05G098	PAT-19486 31M05G079 150845	FA: ME	540734 31M05H061 urces: Esri, HERE, Ga O, NPS, NRCAN, Geo TI, Esri China (Hong k	Base, IGN, Kadaster N	L, Ordnance Survey, I	Ėsri Japan,



Overview





Projection: Web Mercator

