

## ORDER

## SECTION 35, THE MINING ACT, R.S.O. 1990

## **ORDER NO. W-S-120/24**

The SURFACE RIGHTS of the area outlined in red on the attached sketch, situated in the Townships of Blezard, Bolger, Boon, Denison, Drury, Dunlop, Gaiashk, Garson, Gerow, Gough, Gould, Grasett, Gunterman, Hyman, Jogues, Joubin, Kamichisitit, Nouvel, Porter, Proctor, Shibananing, Tennyson, Timmermans, and Wells, in the Sudbury and Sault Ste. Marie Mining Divisions, containing 13,180.94 hectares more or less, are hereby WITHDRAWN from prospecting, mining claim registration, sale and lease.

This area is WITHDRAWN at the request of the Ministry of Natural Resources to allow for the construction of a hydro transmission line.

Saving, excepting and reserving hereto and herefrom, all other lands patented, sold, leased or otherwise alienated by the Crown at the date of this Order.

Any alienated lands lying within the limits of these withdrawn areas that revert to the Crown subsequent to the date of this Order will automatically be considered to be withdrawn as part of this Order.

This order comes into effect upon signing.

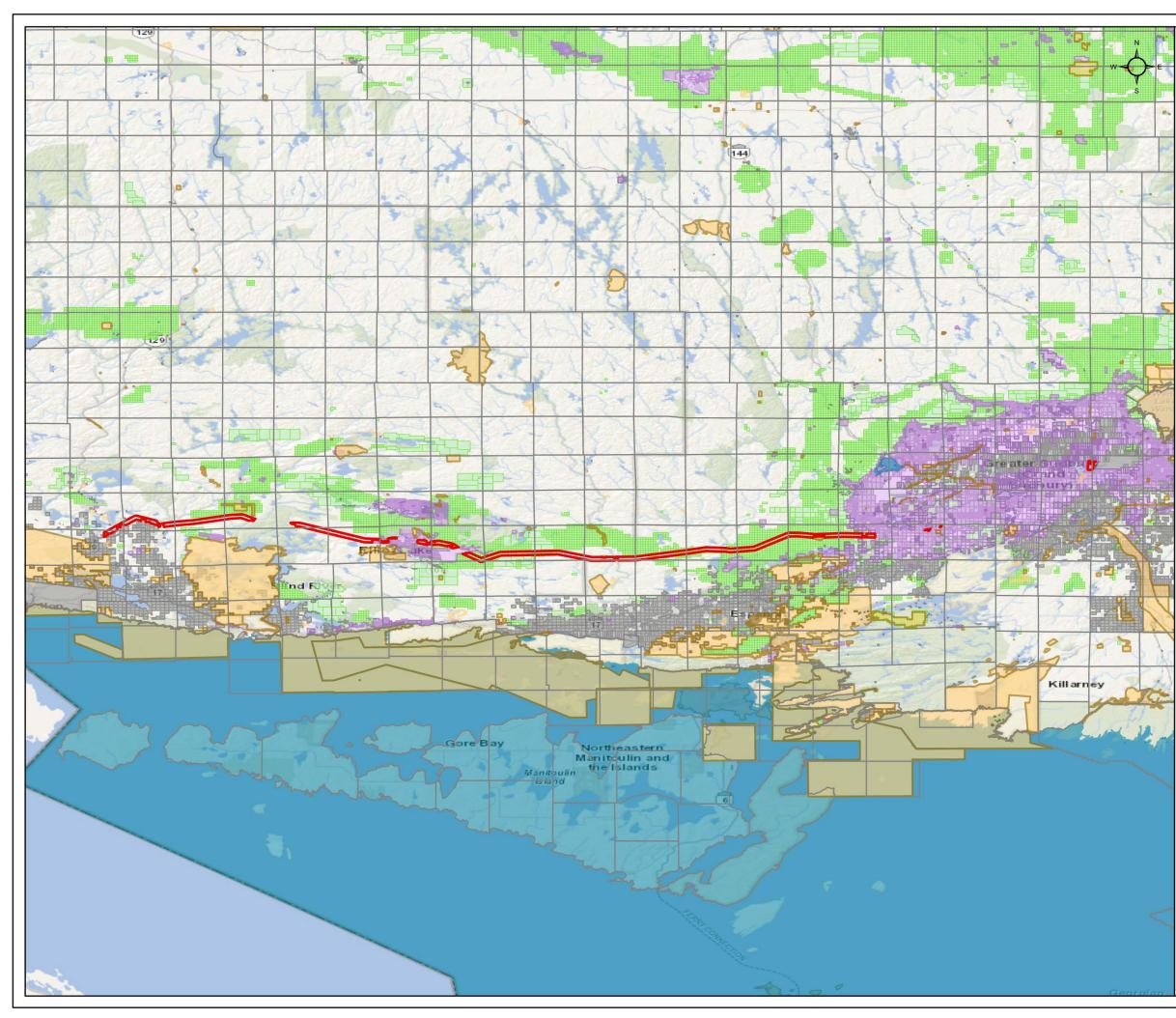
Date: January 28, 2025

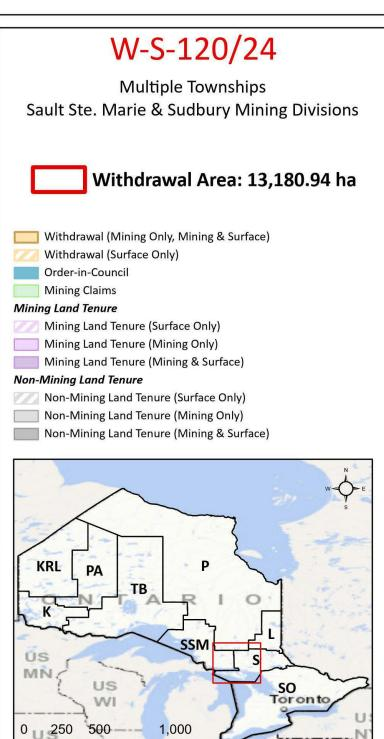
John Auchler Digitally signed by John Hechler Date: 2025.01.28 13:14:15 -05'00'

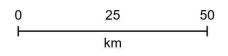
(for) Afsana Qureshi, Assistant Deputy Minister Mining Lands Section Mines and Minerals Division

Time: 1:14 PM

Copies: Senior Manager, Mining Lands Section, MINES, Sudbury Provincial Mining Recorder, MINES, Sudbury Provincial Lands Specialist – CLR







Scale: 1:1,000,000 Date: 01/08/2025 Projection: NAD 1983 CSRS

km

IA



© King's Printer for Ontario, 2025